Willets Point

Queens Community Board 7 Bimonthly Remediation Update May 10, 2023





Project Overview

Location

- 61 acres (23 of which are City-owned) situated between Corona & Flushing
- Proximity to 7 train, LIRR, major highways, LaGuardia Airport, Citi Field, & Flushing Meadows Corona Park

Opportunities


- Creation of a new mixed-use, mixedincome community
- Cleanup of the area and surrounding waterways
- Place to live and work as well as a destination for visitors
- Generator of economic growth for Queens





Ongoing Remediation and Infrastructure Progress

- Groundbreaking for Phase 1 affordable homes set for 2023
- Remediation substantially completed
- Street, Utility, and infrastructure construction underway:
 - Installation of water main
 - On-site platform and road construction
 - Utility Installation ongoing

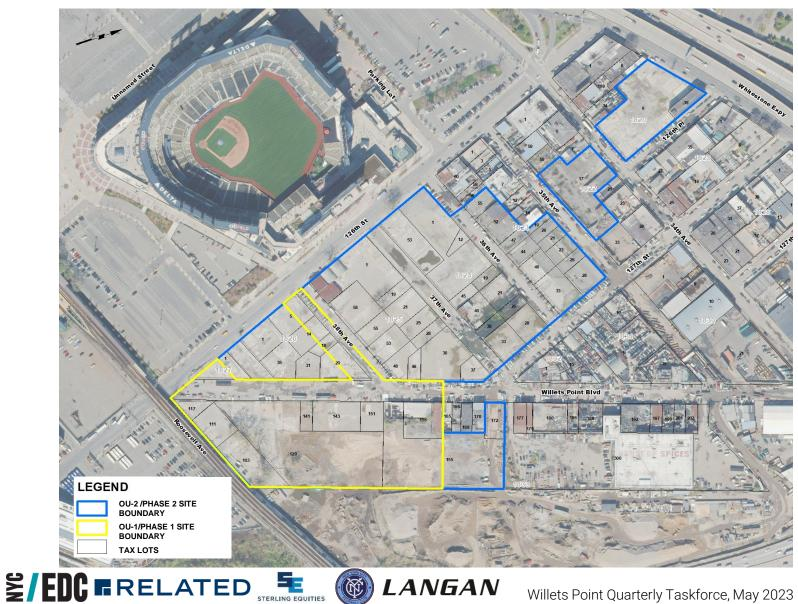




Remediation Updates



Willets Point Brownfield Site Location



Willets Point Quarterly Taskforce, May 2023

Willets Point Remediation and Regulatory Progress (OU-1)

OU-1 Remediation is complete and under review by NYSDEC

- 1. <u>Groundwater Treatment</u>
- In-situ groundwater treatment completed on January 17, 2023
- Post in-situ groundwater treatment soil and groundwater samples collected on February 16, 2023
- Now that in-situ groundwater treatment is complete, quarterly groundwater performance monitoring to continue in May 2023
- 2. <u>Construction Completion Report</u>
- Details Remedial Action Construction at OU-1 including removal of contaminated soil, fill, fluids, and underground storage tanks
- Details analytical results of documentation soil sampling
- Details the in-situ groundwater treatment and the post in-situ groundwater treatment soil and groundwater sample analytical results
- Describes permanent protective measures (engineering controls and institutional controls)
- Submitted to NYSDEC on April 4, 2023 for review
- 3. Interim Site Management Plan
- Details all future institutional controls and current engineering controls, and describes procedures necessary to ensure long-term protection
- Submitted to NYSDEC on March 20, 2023 for review



Willets Point Remediation and Regulatory Progress (OU-1) Remediation and Regulatory Update:

- The backfill and restoration of site cap was completed on February 7, 2023 in the in-situ groundwater treatment area
- Quarterly Groundwater Performance Monitoring will continue in May 2023 now that in situ groundwater treatment is complete
- Foundation work for 72-inch diameter trunk water main underway



MECHANICAL MIXING OF IN-SITU GROUNDWATER TREATMENT REAGENTS



IN-SITU GROUNDWATER TREATMENT AREA RESTORED TO PREVIOUS CONDITIONS



OU-1 Conditions Post-Remediation





Willets Point Quarterly Taskforce, May 2023

Willets Point OU-2/Phase 2 – Regulatory Update



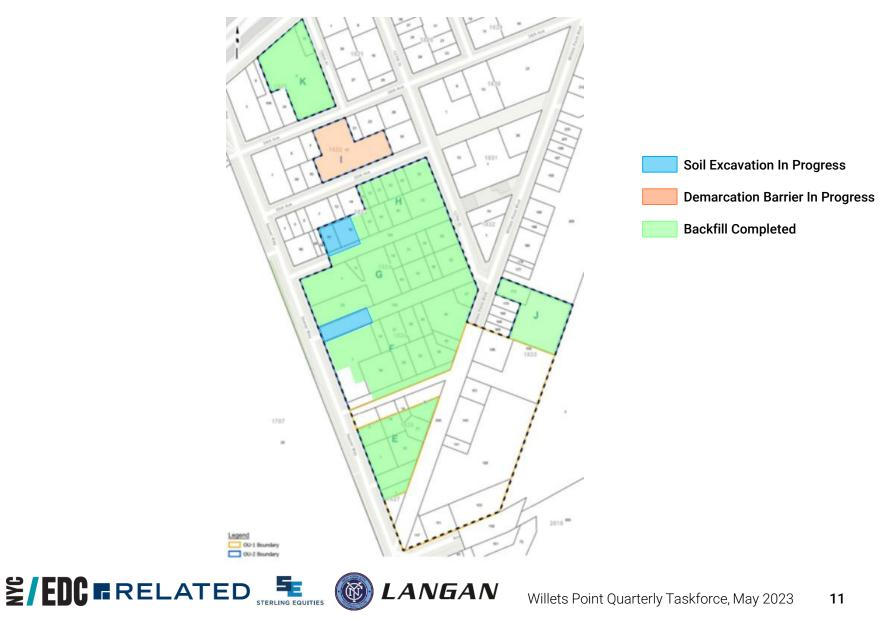
Willets Point Remediation and Regulatory Progress (OU-2)

Remediation and Regulatory Update:

- Interim Remedial Measure Work Plan Approved
- Interim Remedial Measures Completed July 8, 2022
- Interim Remedial Measures Construction Completion Report Completed February 13, 2023
- Remedial Action Work Plan *Approved* June 17, 2022
- RAWP Implementation *Underway*
 - Community Air Monitoring, Building Demolition, Concrete Removal and Disposal, Stormwater Controls, Material Disposal and Export, Groundwater Treatment, Backfill Import and Placement, Demarcation Barrier Installation, Groundwater Containment Wall Installation, and Support of Excavation Installation
 - Independent Environmental Monitor present during remedial activities



Willets Point Remediation and Regulatory Progress (OU-2)




Willets Point Remediation and Regulatory Progress (OU-2)



IMPORTING STONE FOR COMPOSITE COVER SYSTEM



AIR MONITORING IN AREA E



GROUNDWATER TREATMENT IN AREA J









PLACEMENT OF CLEAN FILL FOR COMPOSITE COVER SYSTEM IN AREA F Willets Point Quarterly Taskforce, May 2023

Willets Point BCP Schedule

Next Steps:

- 1. OU-1 / Phase 1 Remedy Closeout/Reporting Q2 2023
- 2. OU-2 / Phase 2 Remedial Action Ongoing
 - 1. Remedial action anticipated to take approximately 1 year



WILLETS POINT REDEVELOPMENT PRESENTATION TO QUEENS COMMUNITY BOARD 7

MAY 10, 2023

QUEENS DEVELOPMENT GROUP





















AGENDA

Project Phases & Masterplan Phase 2 - Housing, Retail & Stadium Stadium Design Public Open Space Zoning Actions

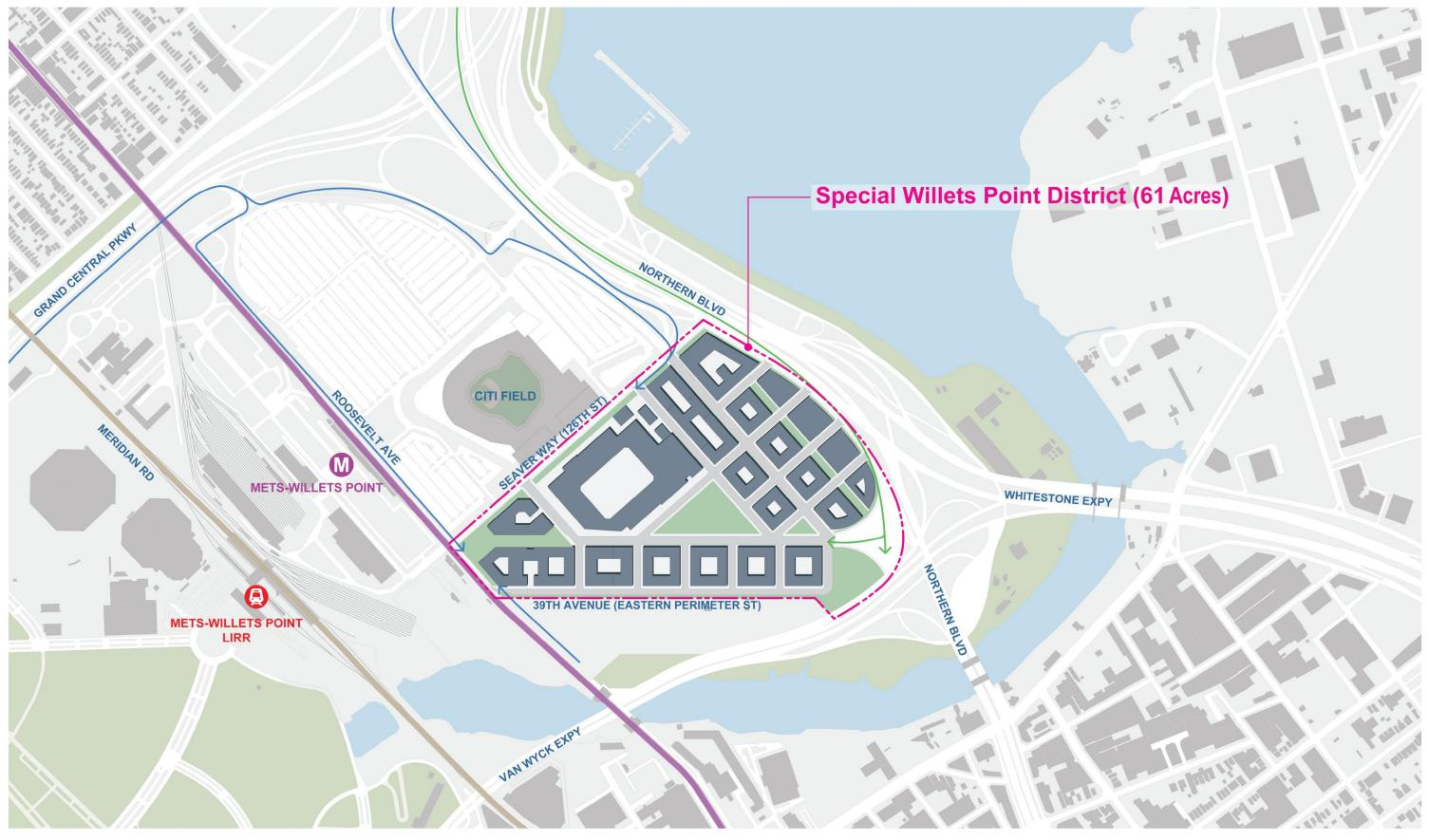
QDG











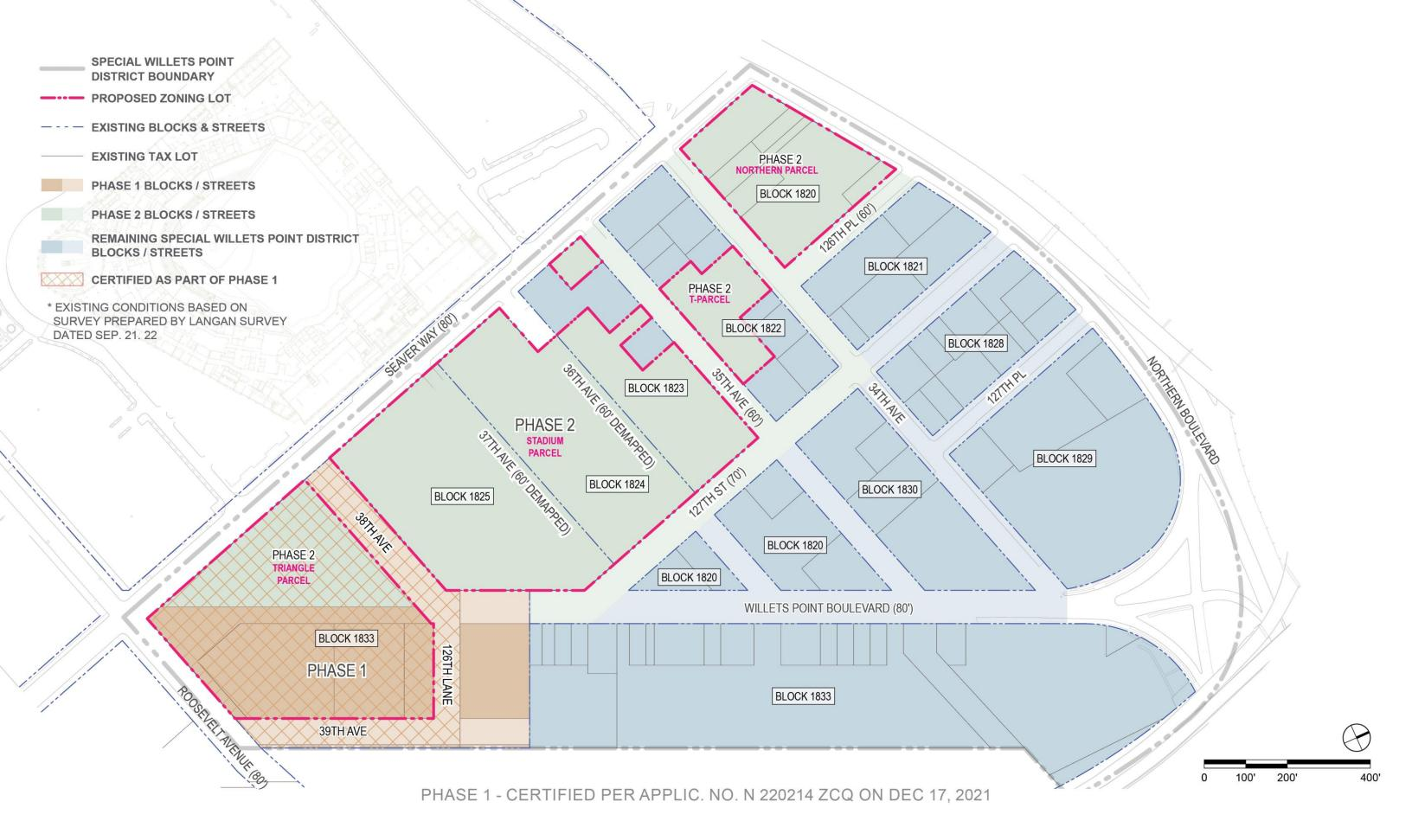
QDG



WILLETS POINT LOCATION / LAND

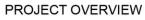


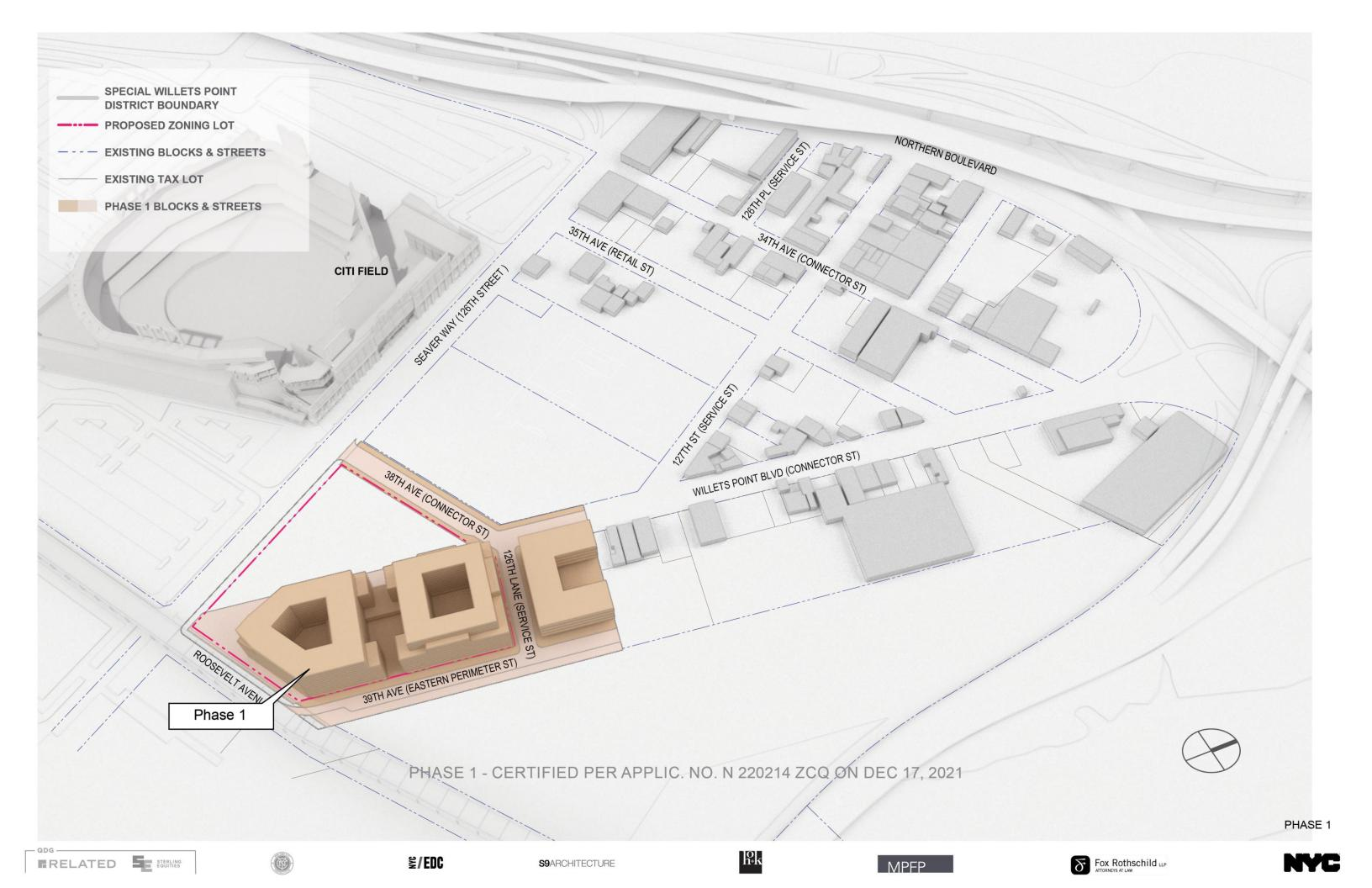














- QDG






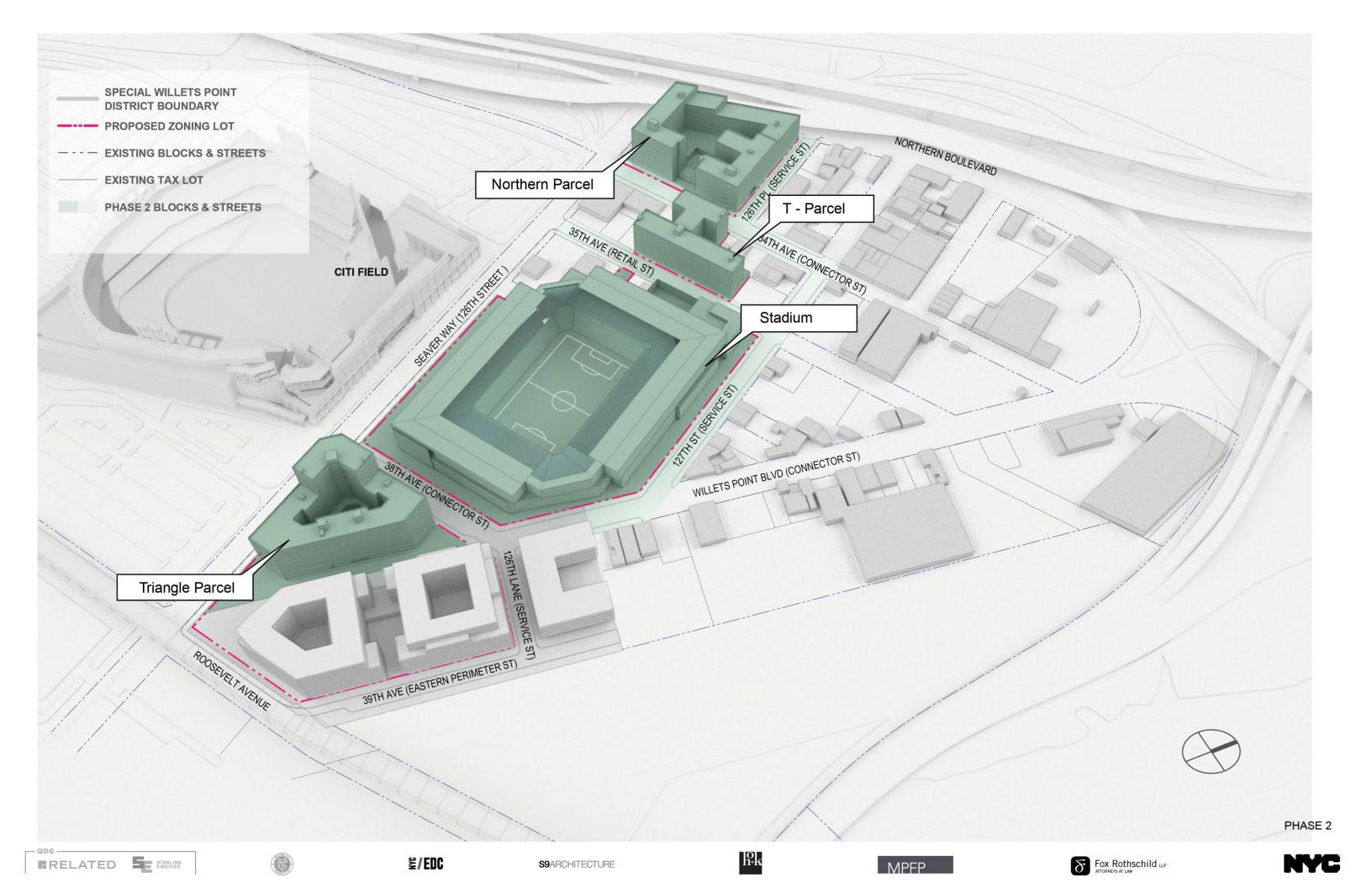
PHASE 1 AERIAL VIEW




Fox Rothschild LLP











EXISTING CONDITION AERIAL VIEW



Fox Rothschild LLP







PHASE 2 INTERIM CONDITION AERIAL VIEW





AGENDA

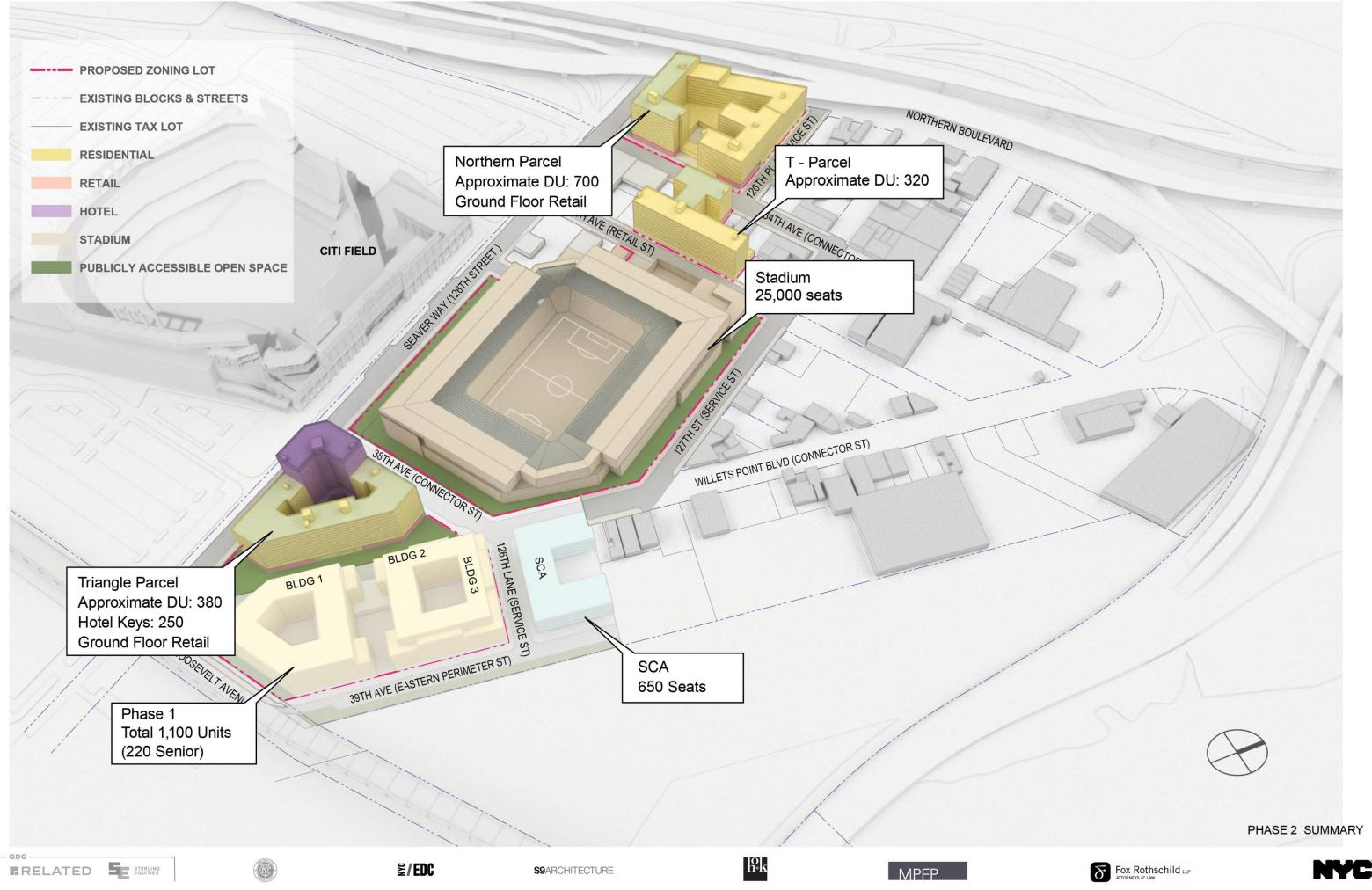
Phase 2 - Housing, Retail & Stadium

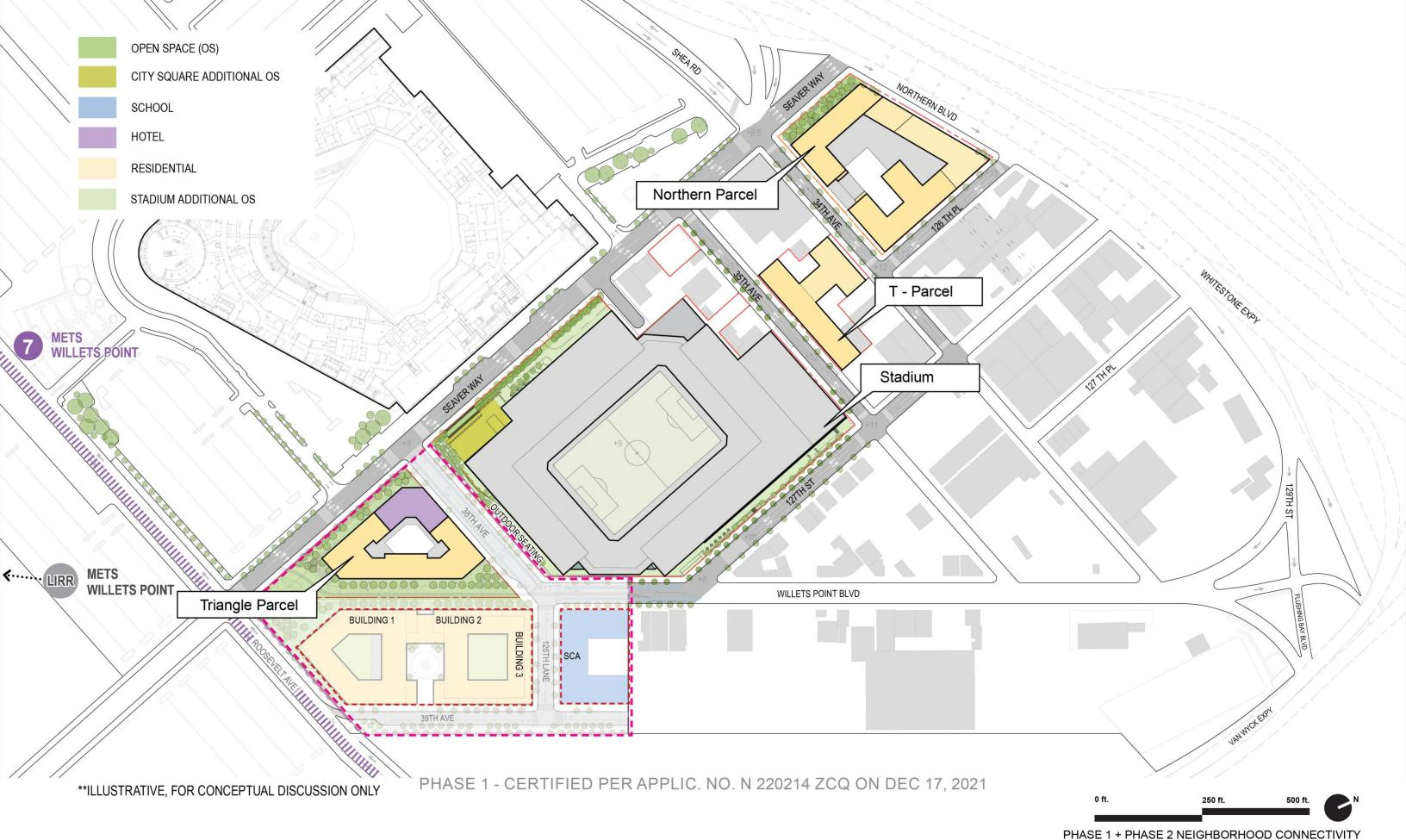












- QDG

\≦/EDC



MPFP

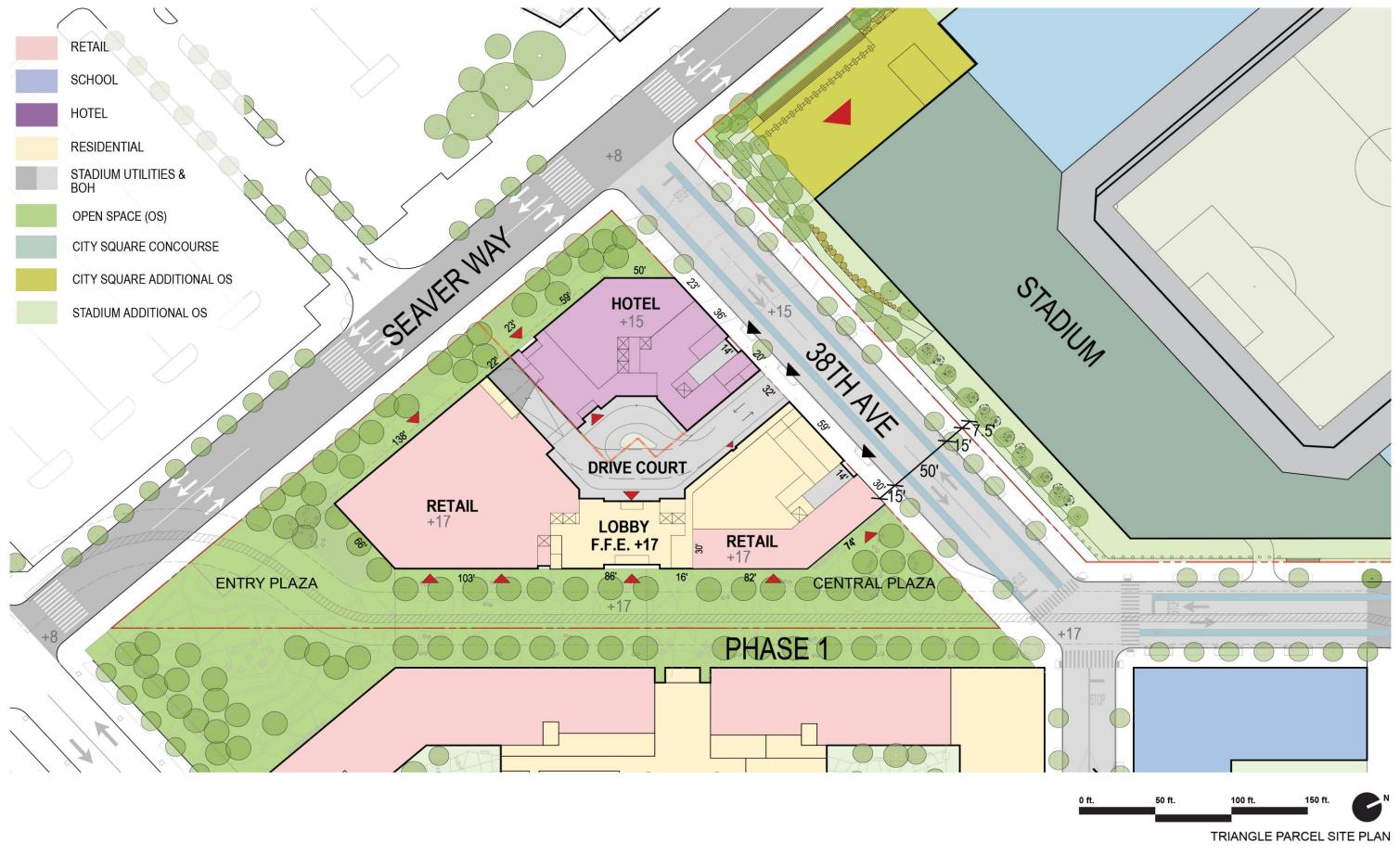
h+k







TRIANGLE PARCEL



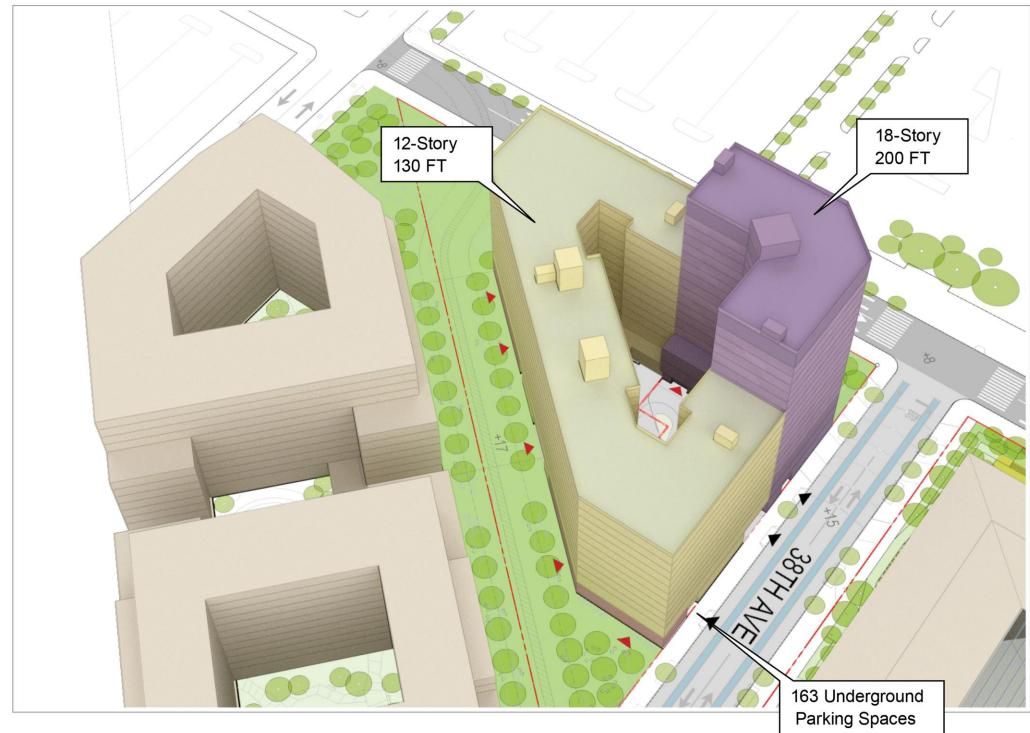
QDO







TRIANGLE PARCEL



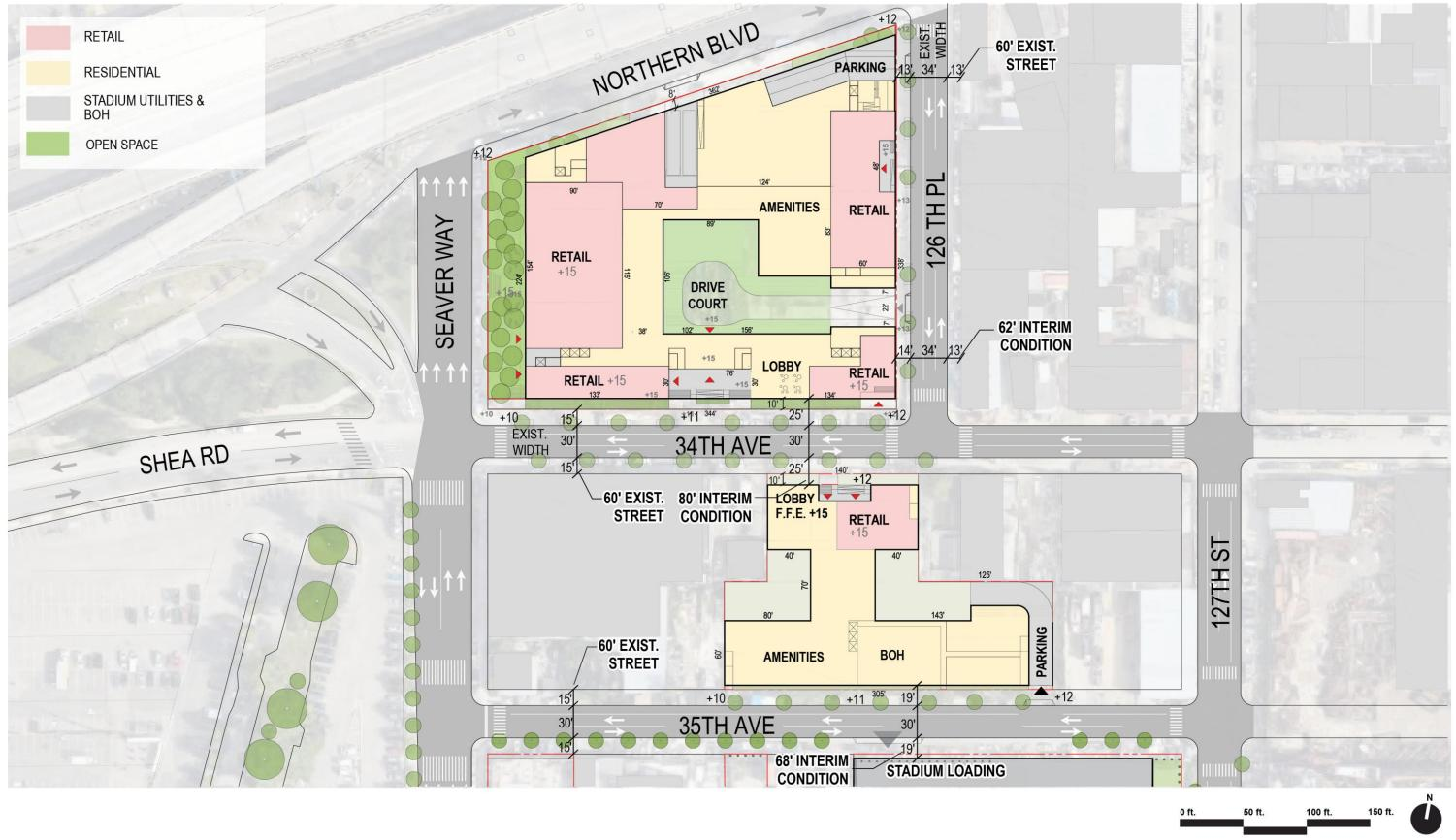
- QDG





NORTHERN PARCELS

NORTHERN PARCEL & T PARCEL

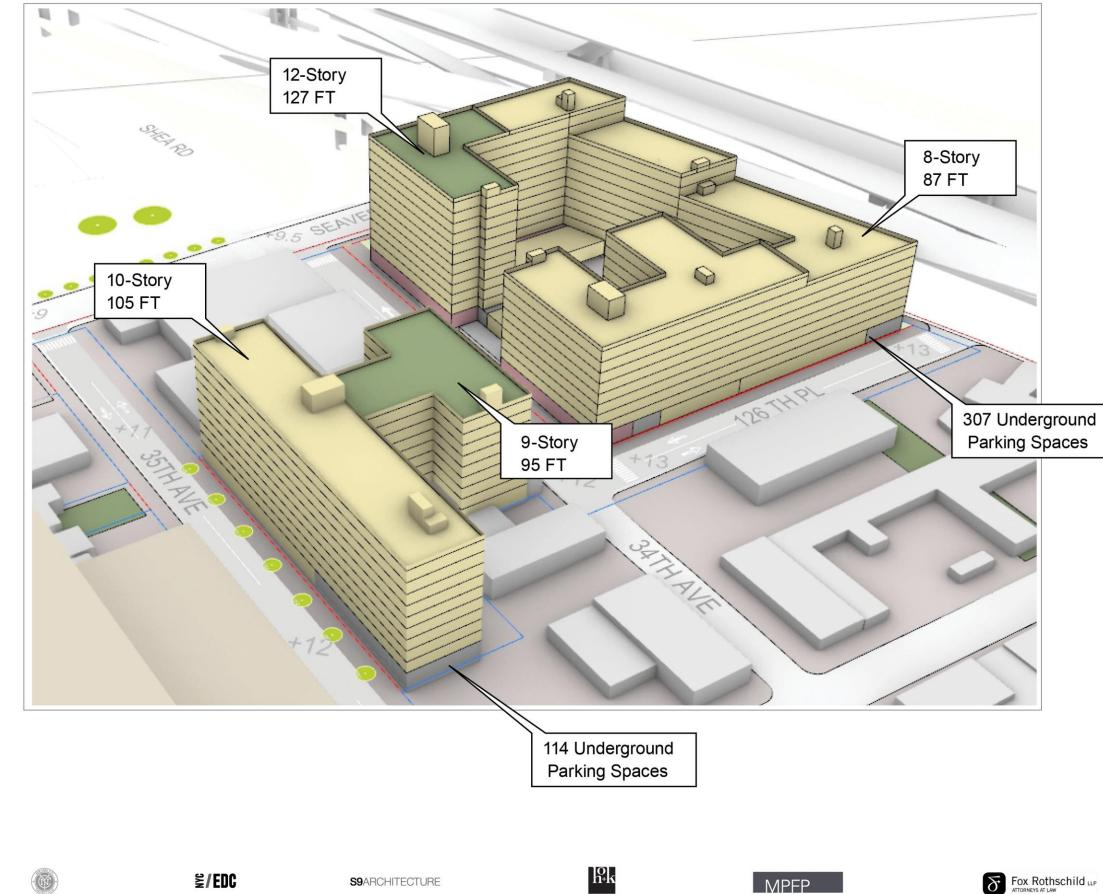


OPTION A GROUND FLOOR PLAN





NORTHERN PARCELS



- QDG -





MPFP

AGENDA

Stadium Design











WHAT IF... A stadium reflects New York's honesty and vibrancy?





$$\delta$$





WHAT IF... A stadium is the community's gravitational center?









Fox Rothschild LLP



A stadium can **renew** the **heritage** of the past?







Fox Rothschild LLP



WHAT IF...

A stadium **represents** our **values**?













Creating the best live fan experience in NYC sports Building a stadium that **authentically** represents **our city** Ensuring our stadium is **embedded** in the **community** Integrating technology to make a future-forward stadium Constructing a stadium that will be a model of sustainability

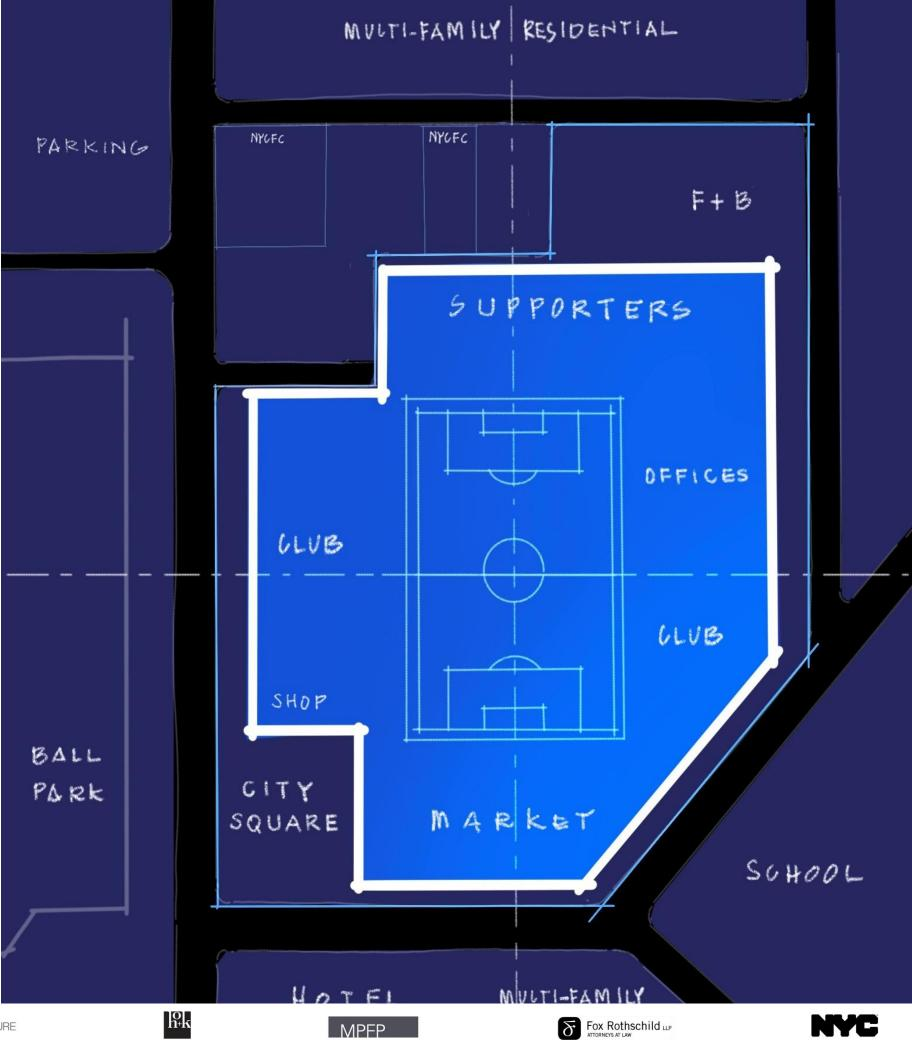
h+k





CONTEXTUAL CATALYST





)

≌/EDC

S9ARCHITECTURE



INSPIRED BY DRIVE AND FOCUS

Bronx

Queens

Brooklyn

Wahhattan



Fox Rothschild LLP



MUIGATS 902N092 1.14114

SPONSOR STADIUM

















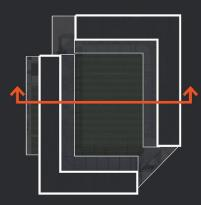












TRANSVERSE SECTION

MPFP







-QDG

























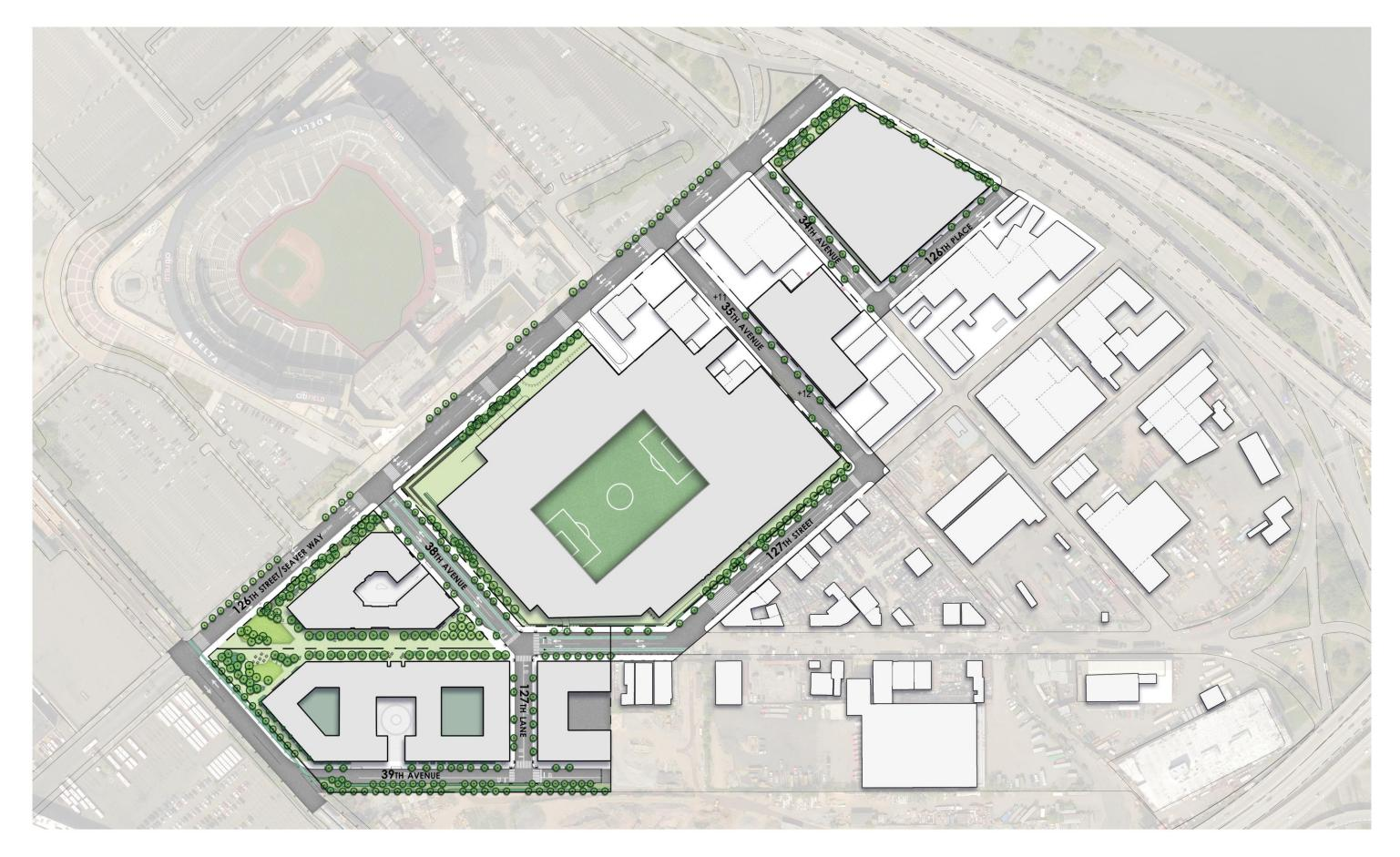
AGENDA

Public Open Space









DISTRICT OPEN SPACE MASTER PLAN







Fox Rothschild LLP



SCALE: 1" = 200'-0"



DISTRIC OPEN SPACE - PHASE 1 & 2



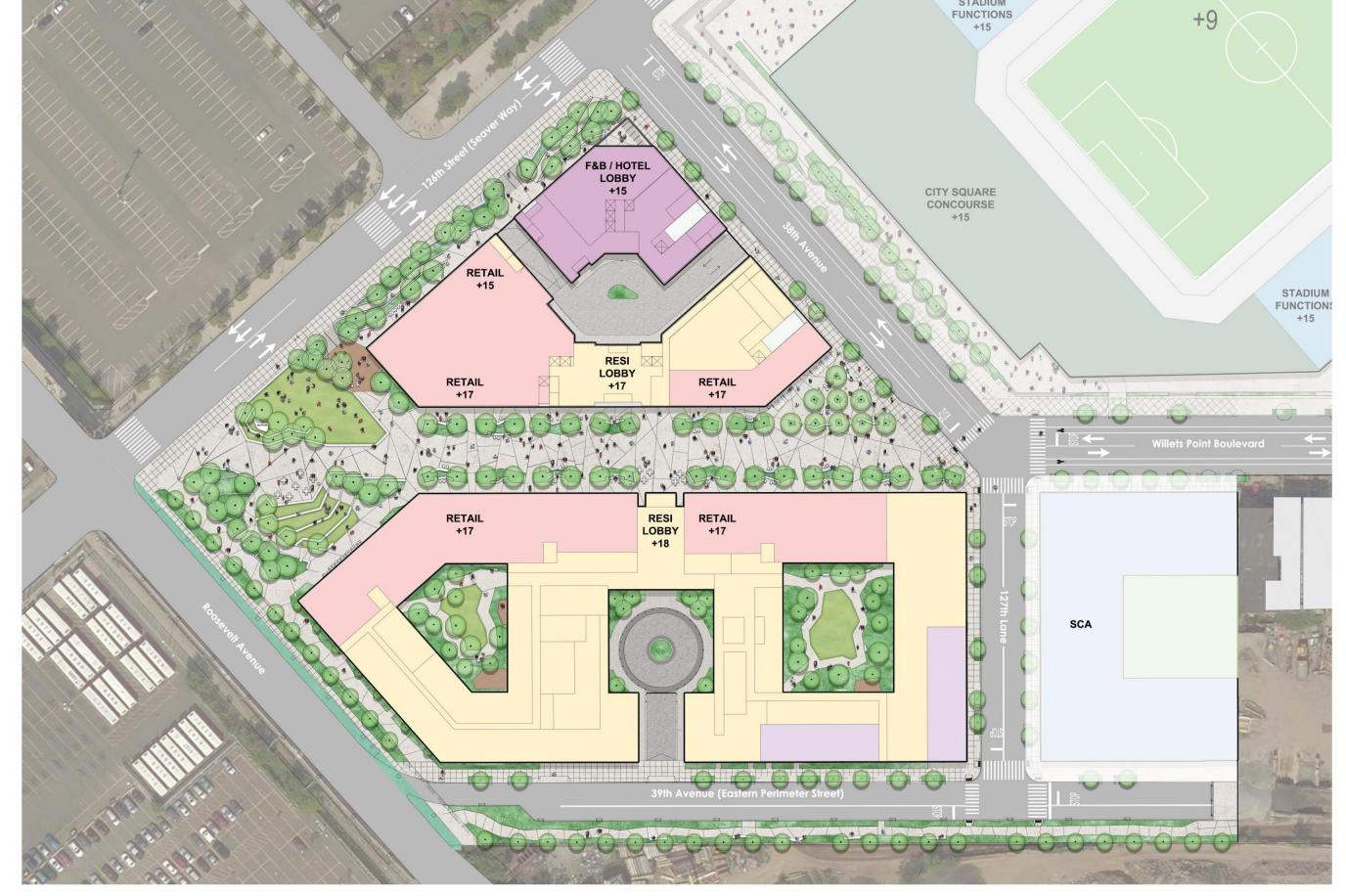


SCALE: 1" = 200'-0"



Fox Rothschild LLP





TRIANGLE PARCEL OPEN SPACE PLAN - PHASE 1 & 2





SCALE: 1" = 80'-0" **RETAIL TENANTS, FLOORPLATES, AND ENTRANCES ARE SUBJECT TO CHANGE**

TRIANGLE PARCEL OPEN SPACE



Fox Rothschild LLP





ENTRY PLAZA AT SEAVER WAY AND ROOSEVELT AVE - PHASE 1 & 2















ENTRY PLAZA AT SEAVER WAY AND ROOSEVELT AVE - PHASE 1 & 2













SEAVER WAY OPEN SPACE - PHASE 2

- QDG













SEAVER WAY OPEN SPACE - PHASE 2













SEAVER WAY OPEN SPACE - PHASE 2













CENTRAL PLAZA OPEN SPACE - PHASE 2





MPFP









CENTRAL PLAZA OPEN SPACE - PHASE 2













STADIUM OPEN SPACE AND CENTRAL PLAZA CONNECTIVITY - PHASE 2













STADIUM OPEN SPACE AND CENTRAL PLAZA CONNECTIVITY - PHASE 2













STADIUM OPEN SPACES





Ν

NORTHERN PARCEL OPEN SPACE



Fox Rothschild LLP











126TH STREET OPEN SPACE - STADIUM













126TH STREET OPEN SPACE - STADIUM













126TH STREET OPEN SPACE - STADIUM











AGENDA

Zoning Actions







ZONING ACTIONS REQUESTED

- SPECIAL PERMIT FOR STADIUM IN EXCESS OF 2,500 SEATS (ZR SECTION 74-41) •
- SPECIAL PERMIT FOR TRANSIENT HOTEL IN A COMMERCIAL DISTRICT (SECTION 74-802) ۲
- SPECIAL PERMIT FOR USE/BULK MODIFICATIONS IN SPECIAL WILLETS POINT DISTRICT ۲ (SECTION 124-60)
- ZONING TEXT MODIFICATIONS TO SPECIAL WILLETS POINT DISTRICT •
- CHANGES TO THE CITY MAP (TO MAP PHASE 1 STREETS) •
- **ZONING CERTIFICATIONS (SECTION 124-05)** •







ULURP APPROVALS **PROPOSED TIMELINE**

















INVESTING IN THE WORLD'S BOROUGH HOUSING IS THE GOAL!

WILLETS POINT







MPFP





