

# Hunts Point Vision Plan Task Force Update

May 1, 2012



## Meeting Agenda

- Welcome
- Vision Plan Update
  - Hunts Point Workforce1 Career Center
  - South Bronx Greenway
  - Food Distribution Center Development
    - Produce Market Redevelopment
    - Halleck Industrial Development Site RFP
    - Alternative Fuel Station
    - NYCDOT Hunts Point Clean Trucks Program
  - Sheridan Expressway-Hunts Point Land Use & Transportation Study

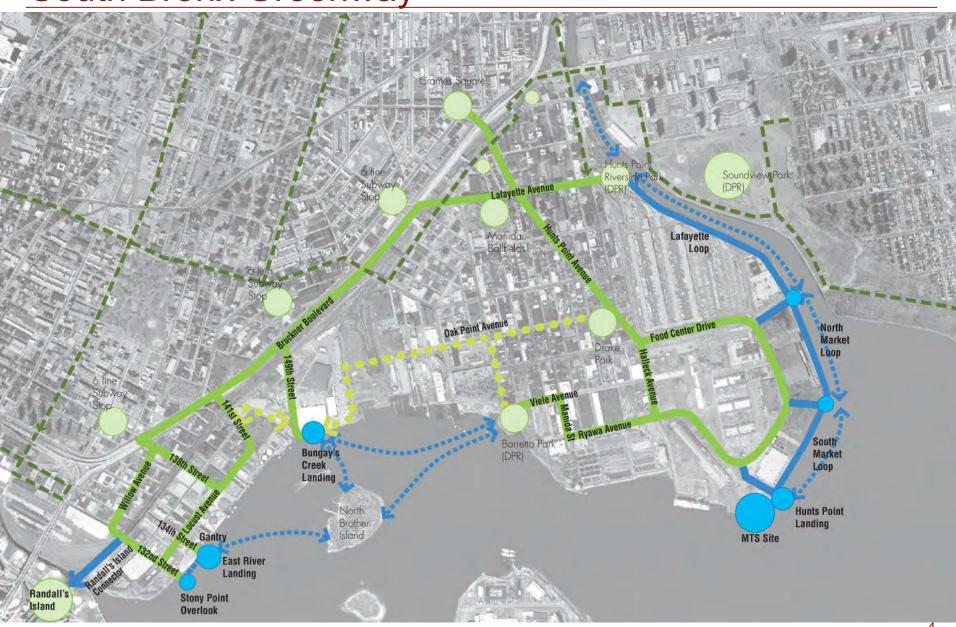
## Hunts Point Workforce1 Career Center (HP WF1CC)

- Job placements overall through the Hunts Point WF1CC:
  - **2009 = 1.030**
  - **2010 = 1,318**
  - **2011 = 1,366**
  - 2012 (January April) = 476
- Hunts Point residents placed system-wide (all 5 boroughs):
  - **2009** = 839
  - **2010 = 625**
  - **2011 = 852**
  - 2012 (January April) = 160
- Hunts Point Community Partners
  - 2011: 83 placements, 138 referrals to job opportunities
  - 2012 Goal: 150 partner placements
  - Worked with 26 Community Partners in 2011 including:
    - Bronx Works

    - Department of Labor
    - F.E.G.S
    - Goodwill
    - Job Corps

- New York Public Library
- CUNY Hostos
  NYC Department of Parks and Recreation
  - Southeast Neighborhood Centers
  - SUNY Bronx Educational Opportunities Center

South Bronx Greenway



# SBG: Phase I Project – Lafayette Avenue Streetscape



Anticipated construction completion: Substantially complete

## SBG: Phase I Project – Hunts Point/Spofford Ave Streetscapes



Anticipated construction completion: Substantially complete

## SBG: Phase I Project – Hunts Point Landing – current concept



Anticipated Construction Completion: Late June / Early July 2012

SBG: Phase I Project – Food Center Drive



Anticipated Construction Start: Winter 2012

# SBG: Phase I Project – Randall"s Island Connector



## Produce Market Redevelopment





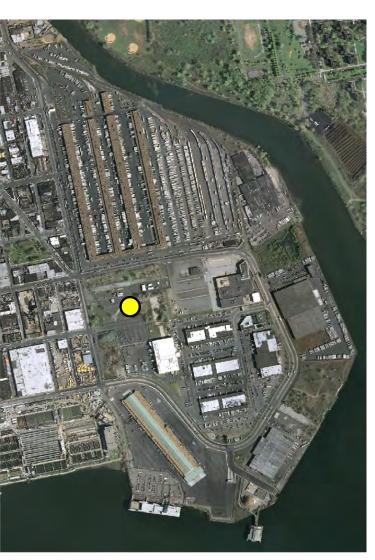
### **Project Update**

- Renewed lease with Coop for 3 years
- Performing design and environmental due diligence
- Pursuing City, State & Federal funding
  - NY Regional Council Award: \$28.5M
  - Anticipated CMAQ Award: \$25M
  - Submitted TIGER Application: \$15M

## **Project Goals**

- Increase annual rail volume
- Decrease truck idling time and diesel emissions
- Replace diesel-powered trailers and emissions with new refrigerated warehouse facilities
- Increase access to affordable and NYS produce
- Reserve space for a waterfront greenway that provides opportunities for employees to bicycle and walk to work

## Halleck Industrial Development Site



O Site of Proposed Facility

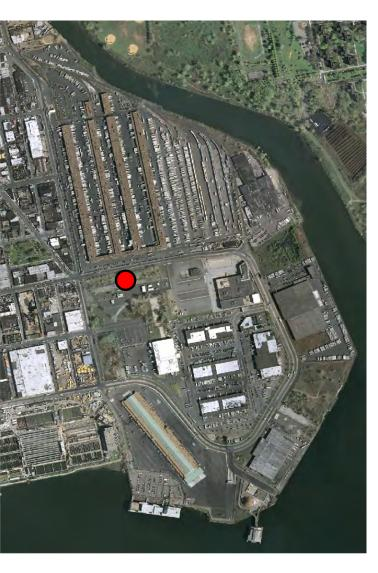
#### **New Development Site in the Food Distribution Center**

- 425,000 SF (9+ acres)
- Vacant and shovel-ready site
- Access to both Halleck Street and Food Center Drive
- Proposals for food-related uses do not require ULURP approval process
- NYCEDC performed Interim Remedial Measure, currently awaiting DEC approval letter

#### RFP Released in June 2011

- Priority for food-related uses; also open to industrial and ancillary retail uses
- New "Open-RFP" concept allows for longer timeline to accommodate industrial tenant needs
  - Next submission date May 23, 2012
- Respondents encouraged to minimize additional traffic impacts
- Option for developers to pursue NYCEDC financing for construction
- Respondents required to propose how they would maximize job creation and local hiring

## **Alternative Fuels Facility**



#### **Selected Developer: Atlantis Management Group**

#### Milestones Achieved

- FDNY variances for E85 and B20 secured
- ULURP approval
- PDC conceptual and preliminary design approval

#### **Program**

- Biodiesel, ethanol, CNG, with limited conventional fuels
- Truck maintenance facility for truck conversions
- Complementary uses include food retail, education center
- Targeted local hiring plan and workforce development goals
- Dedicated funding for alt fuels marketing campaign

#### **Schedule**

- Initial Due Diligence & CEQR Completed Summer 2011
- ULURP & Approvals
  Completed Winter 2012
- SDOT Project Design Review & Approval
  Spring Fall 2012
- Remediation & Construction
  Winter 2012 Summer 2014
- Site of Proposed Facility Corner of Halleck Street and Food Center Drive, Hunts Point

## NYCDOT Hunts Point Clean Trucks Program



# **HUNTS POINT CLEAN TRUCKS PROGRAM**

# Eligibility

Truck owners and operators meeting the following guidelines may be eligible to participate in the CTP.

- History of Moving Goods in Hunts Point and/or Port Morris
- Truck(s) are Class 3 to Class 8
- Truck(s) with a Engine Model Year 2003 and Older

For more information, visit www.huntspointctp.com

## Sheridan Expressway-Hunts Point Land Use & Transportation Study

- NYSDOT has been studying the Bruckner Sheridan interchange for an EIS
- The State requested input from the City
- The City received a \$1.5 million federal planning grant to conduct an analysis of the land use and transportation implications of the project
- The study includes:
  - Community Visioning Process (Charrette held October 15, 2011)
  - Traffic network analysis and Hunts Point truck study
  - Land use analysis of the surrounding area and the options identified during the community visioning process
  - An economic impact analysis and a cost-benefit analysis incorporating sustainability measures.



## Sheridan Expressway - Hunts Point Land Use & Transportation Study

•A community working group made up of representatives from the four local Community Boards, elected officials, business owners, and community organizations, has met regularly since the summer to provide feedback and share information.

#### Timeline:

Community Working Group sta

Public Visioning

Public Charrette

Traffic Data Collection

Screening Analysis Results

Scenario Development

Comparative Analysis

Draft Recommendations

Final Recommendations

started Summer "11

Fall 2011

October 15, 2011

Winter 2012

Spring 2012

Summer 2012

Fall 2012

Fall-Winter 2012

June 2013

If you have any questions or want to join the e-mail notification list, please contact us at:

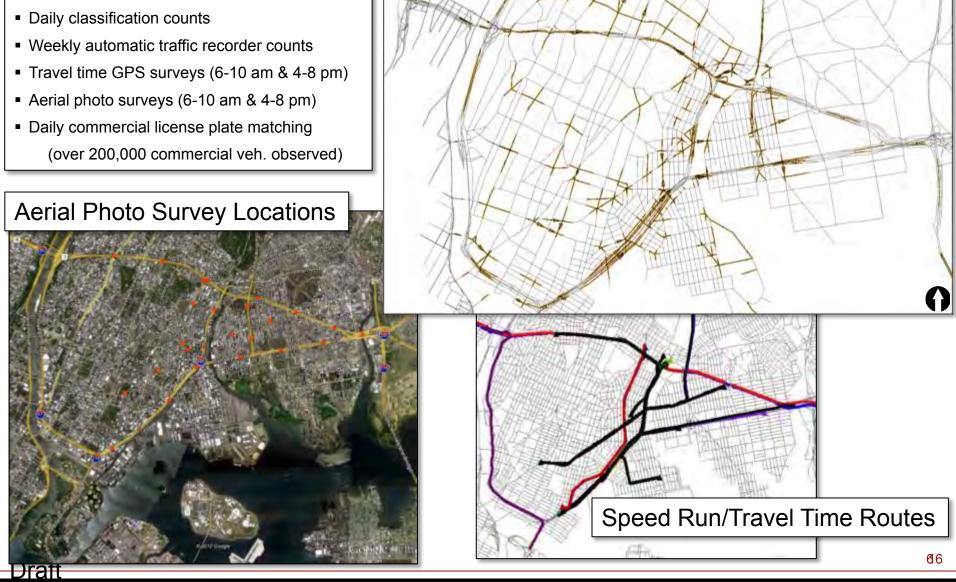
Sheridan\_hp@planning.nyc.gov



## Sheridan Expressway - Hunts Point Land Use & Transportation Study

#### **Data collection throughout South Bronx**

Intersection counts (6-10 am & 4-8 pm)



**Count Data Locations** 

# Discussion

