

Community Working Group May 21, 2012











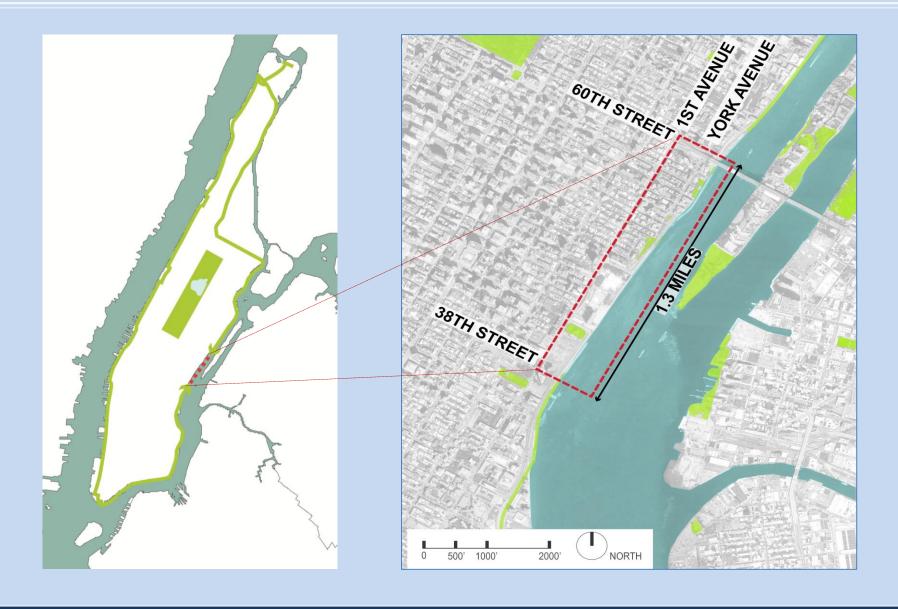
## **Agenda**

- 1. Project Background
- 2. Site Context
- 3. Opportunities
- 4. Breakout Session
- 5. Reporting Back
- 6. Closing and Next Steps



# 1. Project Background

# **Project Site**



## **Manhattan Waterfront Greenway**





#### **Project Overview**

#### Why now?

- City policy promotes public access and active uses on waterfront
- Opportunity to leverage UN's space needs into funding for major piece of public infrastructure







West Harlem Piers Park

#### **Project Overview**

#### + Initial project milestones

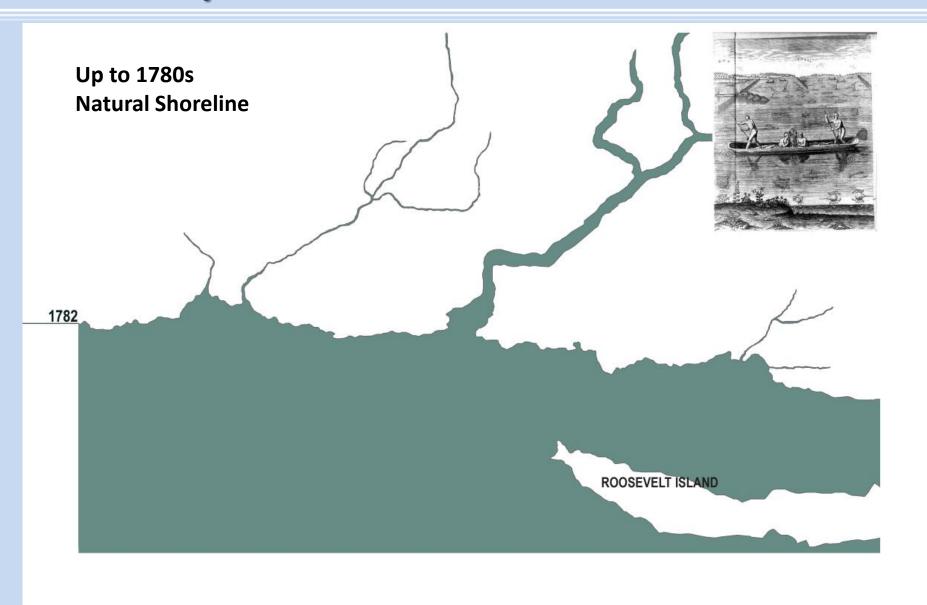
- ✓ State legislation (July 2011) and MOU (October 2011)
- ✓ Establishment of Eastside Greenway and Park (EGAP) Board
- Conceptual design of future esplanade
- Completion of required City and UN milestones
- Restoration of Waterside Pier substructure

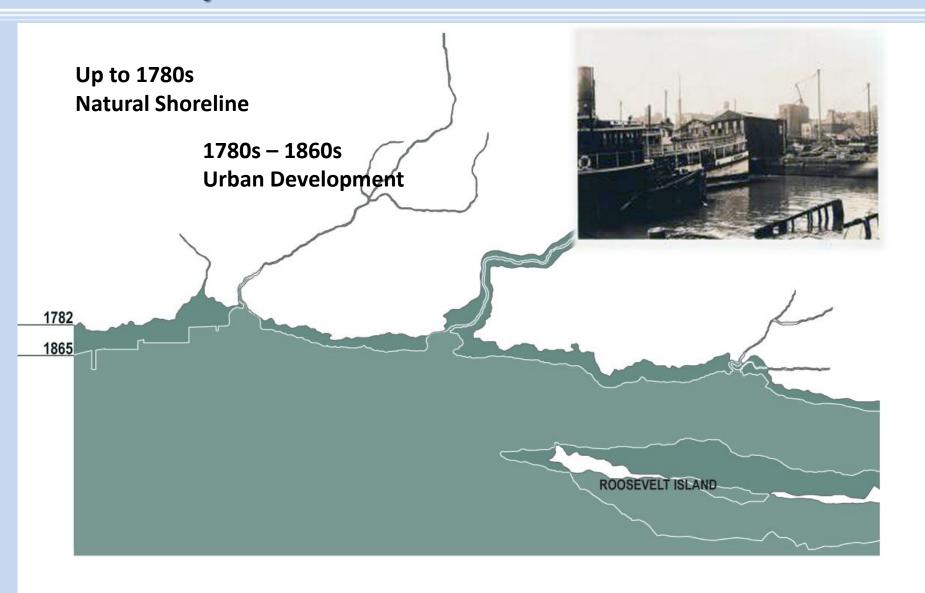
#### Funding sources for esplanade

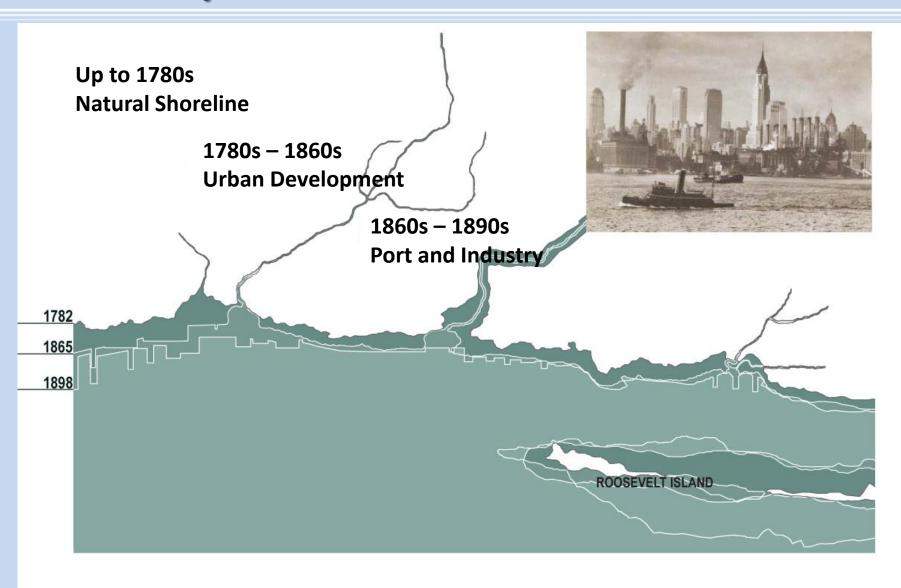
- ✓ Esplanade planning: \$3 million initial payment from UNDC to EGAP Fund; approx. \$2 million from Federal, State, and City sources
- ✓ Waterside Pier restoration: \$13 million from Con Edison
- Esplanade construction: \$70 million from UNDC to EGAP Fund; funding from expected disposition of UN Plaza 1 & 2 (2018 or later)
- \$70 million only becomes available if UN project advances

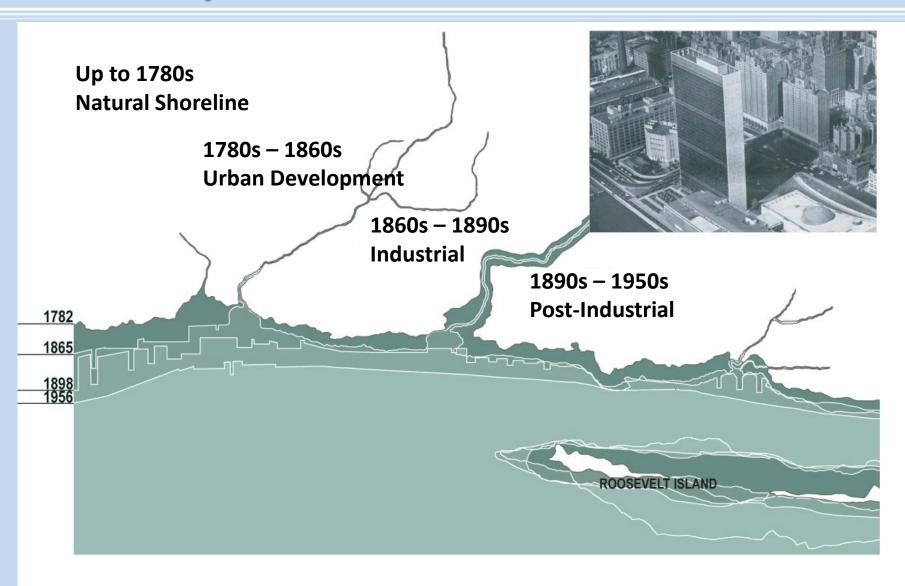


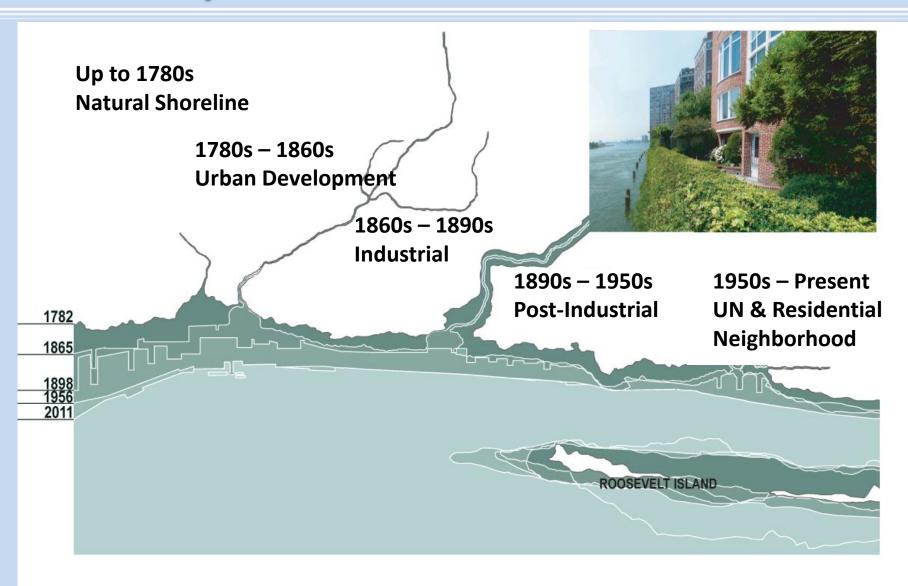
# 2. Site Context








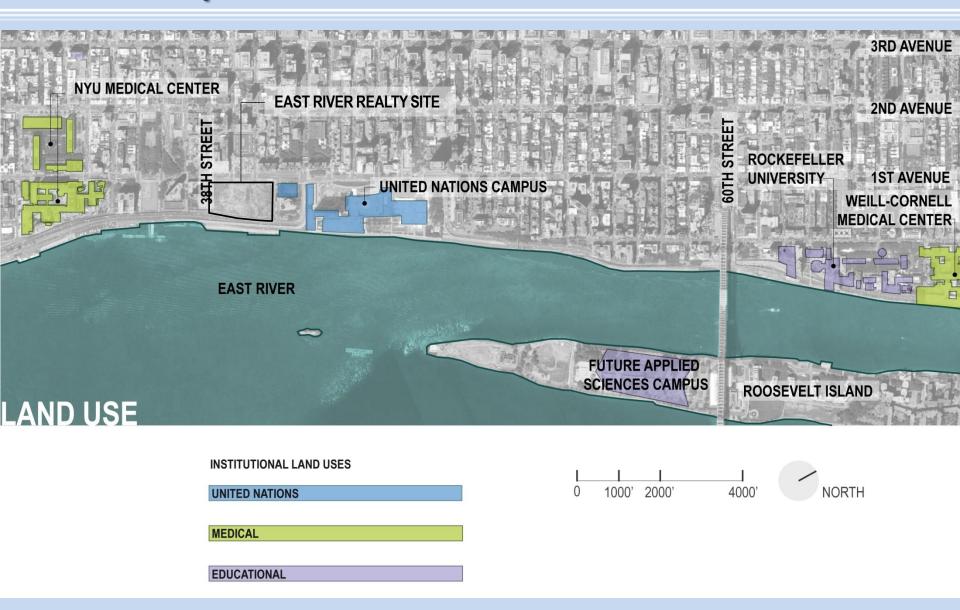


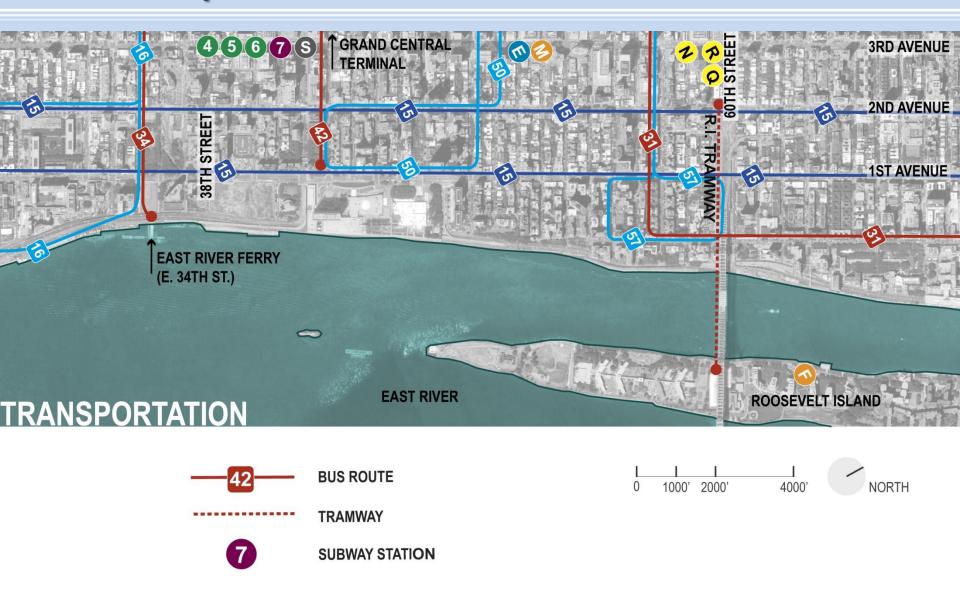


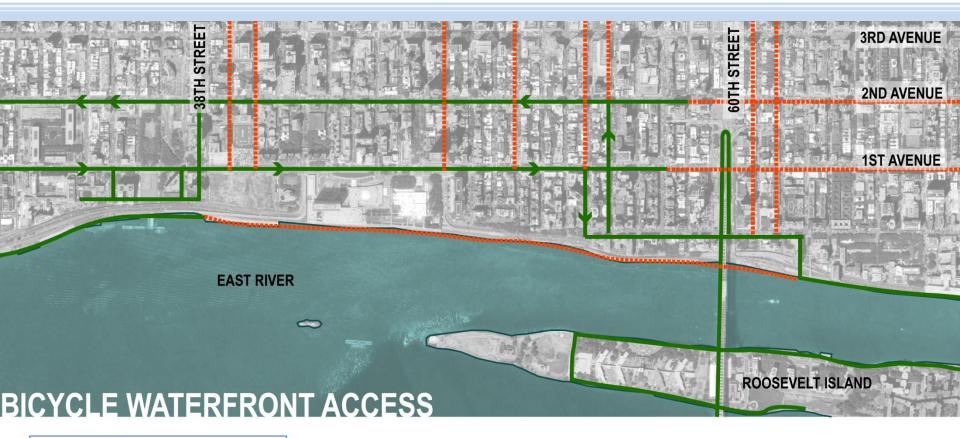












1990 10,900 CYCLISTS

2010 34,100 CYCLISTS

SOURCE: NYC DOT based on a 12 hour screenline count

2006 220 MILES OF BIKELANE

**2009** 424.5 MILES OF BIKE LANE

SOURCE: NYC DOT



**EXISTING BICYCLE ROUTE** 

POTENTIAL BICYCLE ROUTE





#### Site Tour - Waterside Pier (38th-41st Streets)

- + Formerly used by Con Edison for fuel deliveries
- + Approx. 0.8 acre in size, ±45 feet wide
- + Deck, substructure, pilings are in poor condition, need extensive improvements to allow for public use







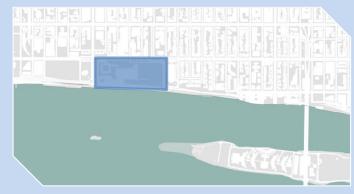



#### Site Tour – UN Campus (42<sup>nd</sup>-48<sup>th</sup> Streets)

- NYC and world landmark, but also major physical barrier to public waterfront access
- + In close proximity to the UN, esplanade and upland connections could raise security issues

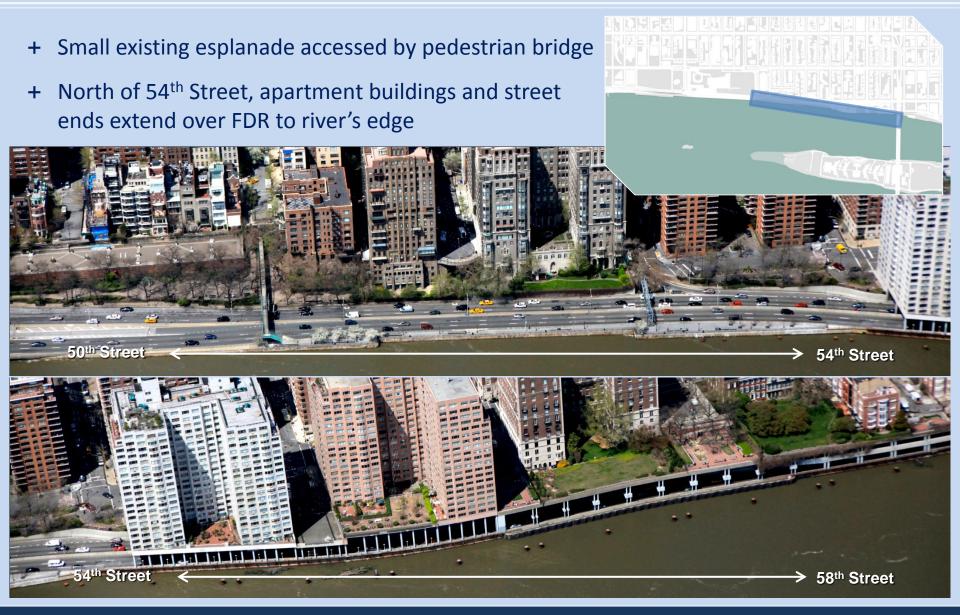








#### Site Tour - Street Grid (48th-60th Streets)



#### **Site Tour – River Conditions**

- + Currents in this section of East River are quite strong and can be very dangerous
- + Water level rises and falls considerably due to tides and boat wakes
- In recent years, marine life such as oysters has been observed



#### Site Tour – FDR Drive

- + Runs along river for entire length of site
- + Poses a major challenge for access to the esplanade
- + Source of noise and exhaust fumes





View north from UN Campus at 48<sup>th</sup> Street



View south from pedestrian bridge at 51st Street

#### Site Tour – ODR Caissons

- + 24 caissons remain from Outboard Detour Roadway (ODR) built during reconstruction of FDR
- + Caissons are in good condition, could possibly be used to support esplanade structure







# **Site Tour – Existing Connections**



37<sup>th</sup> Street
Glick Park
(not in project area)

**51**st **Street** Peter Detmold Park



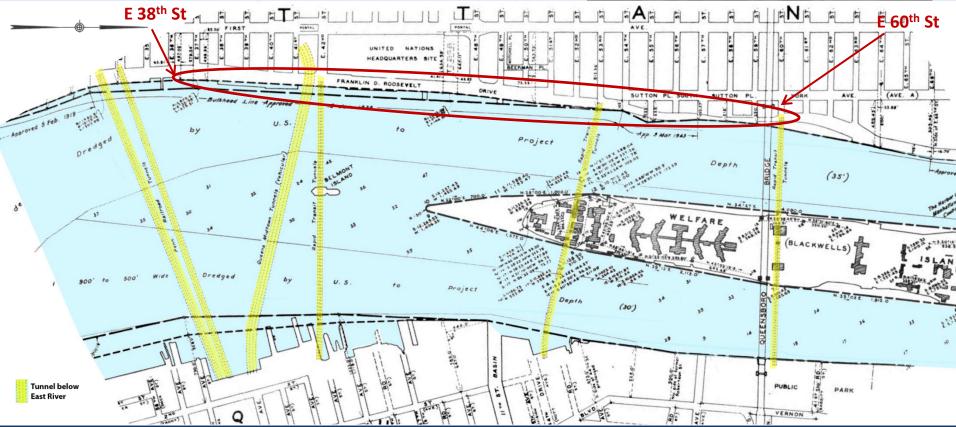


60<sup>th</sup> Street & 63<sup>rd</sup> Street
Andrew Haswell Green Park
East River Esplanade
(not in project area)

#### **Site Tour – Infrastructure**

- + Bulkheads and other infrastructure line river's edge
- + Multiple tunnels pass underneath project site
- + East River is busy shipping channel, with more than 60,000 vessels passing through annually





#### **Site Tour – Subsurface Conditions**

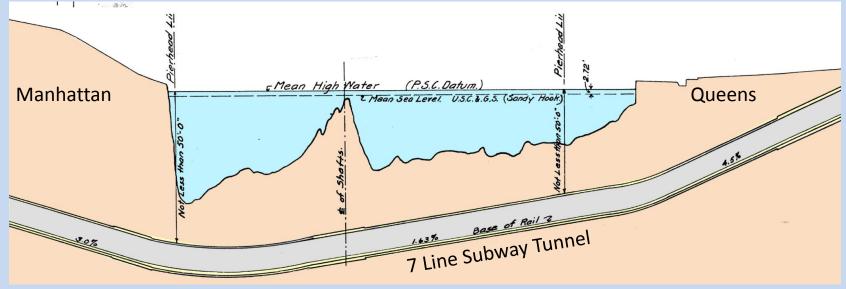
- + River is up to 100 feet deep near shoreline
- + Depth, angle, and quality of bedrock varies considerably



Test borings, March 2012



Waterside Pier substructure



#### **Permitting**



- + Permits required from State DEC related to construction in protected waters
- + DEC generally seeks to limit the coverage area of new in-water structures



+ Army Corps permits required for construction in navigable waterways



+ Coast Guard has influence on Army Corps' decision to grant permits

#### **Cost and Budget Limitations**

- + Constructing greenways and parks on structures in water is expensive
- + In recent projects such as East River Waterfront, Pier 25, and Riverside Park Riverwalk, parks on in-water structures were roughly <a href="three-times">three times</a> more expensive, on average, than waterfront parks built mostly on land



Construction of Outboard Detour Roadway (ODR)



Construction of Pier 15, East River Waterfront Esplanade Phase I



# 3. Opportunities

#### **Project Goals**

- + Complete this section of the Manhattan Waterfront Greenway and create connections to the north and south
- + Connect neighborhoods to the waterfront
- + Create well-functioning and attractive public spaces
- + Work within physical and fiscal constraints to complete the project

#### **Themes:** Movement



Portland (Oregon) Waterfront Greenway



Brisbane, Australia Waterfront



Riverwalk, Riverside Park



San Francisco Waterfront

#### **Themes:** Connections



Intrepid Bridge over West Side Highway



East 78th Street Pedestrian Bridge at John Jay Park



East 63<sup>rd</sup> Street Pedestrian Bridge



West Side Highway Pedestrian Crossing

#### Themes: Activities



**Hoboken Waterfront** 



Gantry Plaza State Park, Queens



Williamsburg (Brooklyn) Waterfront



Stuyvesant Cove Park

# Themes: Public Spaces



Adelaide, California



Keelung Port, Taipei, Taiwan



Jinji Lake Waterfront, Suzhou, China



Rhone River Banks, Lyon, France



# 4. Breakout Session

#### **Questions**

- 1. What would you like to do on the East Midtown Waterfront?
- 2. Where will people going to the esplanade be coming from, and where will they need to get on and off?
- 3. What are the top <u>three</u> features you would like to see on the esplanade, and where?



# 5. Reporting Back

#### **Next Steps**

- + Second working group meeting (targeting July) to present conceptual design options
- + Third working group meeting (fall) to present preferred conceptual design

+ Working group to be convened in future when phases of esplanade receive funding and move forward

- → Please send any additional ideas, comments, or questions to EastMidtownWaterfront@nycedc.com
- → Visit the project web page: <u>www.nycedc.com/project/east-midtown-waterfront</u>