BRONX BROOKLYN MANHATTAN QUEENS QU STATEN ISLAND BRONX BRONX BRONX BROOKLYN BROOKLYN BROOKLYN BROOKLYN BROOKLYN BROOKLYN BROOKLYN BROOKLYN MANHATTAN MANHATTAN MANHATTAN MANHATTAN MANHATTAN MANHATTAN MANHATTAN MANHATTAN MANHATTAN QUEENS QUEENS

Manhattan Greenway

Community Board 6 | Project Update

June 7, 2017

BRONX BRONX BRONX BROOKLYN BROOKLYN BROOKLYN MANHATTAN MANHATTAN QUEENS QUEENS QUEENS QU STATEN ISLAND STATEN ISLAND BRONX BROOKLYN BROOKLYN BROOKLYN MANHATTAN MANHATTAN MANHATTA STATEN ISLAND BRONX BRONX BRONX BRONX

BROOKLYN BROOKLYN

BROOKLYN

DOLLIN BROOKEN BROOKEN BROOKEN BROOKEN BROOKEN BROOKEN BROOKEN

BROOKLYN BROOKLYN BROOKLYN MANHATTAN MANHATTAN MANHATTAN QUEENS QUEENS QUEENS STATEN ISLAND BRONX BRONX BRONX BRONX BROOKLYN BROOKLYN MANHATTAN MANHATTAN MANHATTAN BROOKLYN BROOKLYN BROOKLYN OKLYN MANHATTAN MANHATTAN MANHATTAN BRONX BRONX BRONX. BROOKLYN ROOKLYN STATEN NIX C. Parks EN ISLAND

NEW YORK CITY NHATTAN EENS ISLAND BROOKLYN BROOKLYN BROOKLYN BROOKLYN BROOKLYN

MANHATTAN MANHAT



Agenda

- East Midtown Waterfront Esplanade Overview
- Current Manhattan Greenway Project
- Next Steps



53rd Street Node looking north



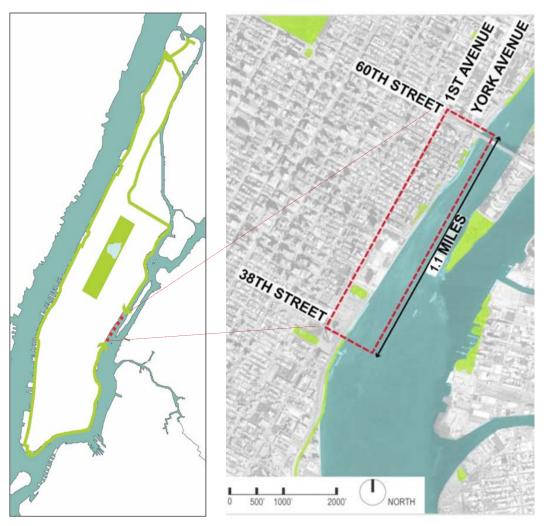
ODR and UN esplanades from Sutton Place looking south



East Midtown Waterfront Esplanade Overview

The EMWE project aims to close a 1.1-mile gap in the Manhattan Greenway

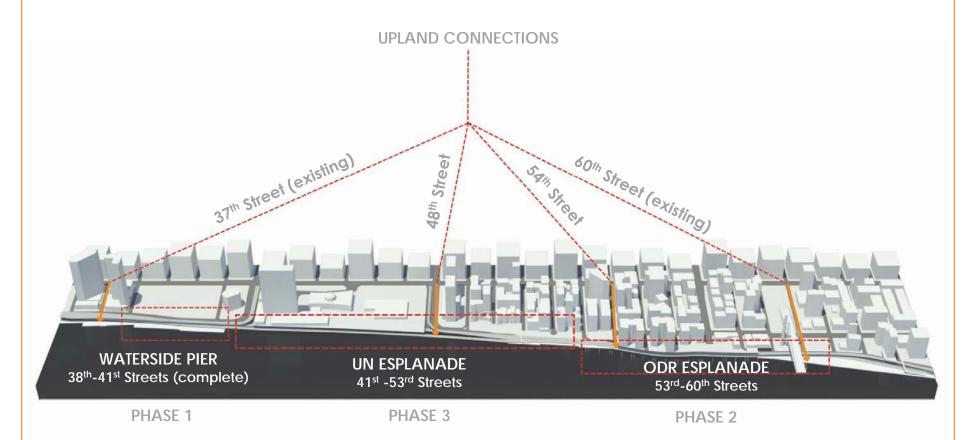
- Project purpose:
 - Construct a continuous esplanade from East 38th
 East 60th Street along the East River
 - Provide critical transportation connection
 - Create new open space to alleviate chronic shortage in the immediate area





East Midtown Waterfront Esplanade Overview

The EMWE project included three sections, to be completed in phases, with new upland connections






East Midtown Waterfront Esplanade Milestones

The City has completed Asser Levy Park, Waterside Pier, and obtained permits for the UN and ODR Esplanades

- City worked with Community Working Group to develop conceptual designs for Waterside Pier, ODR & UN Esplanades (2012-2013)
- Permit applications submitted to DEC, Army Corps, and Coast Guard (2013)
- Asser Levy Place mapped as parkland and activated for recreational use (2014)
- Environmental review complete (2015)
- Waterside Pier reconstructed and opened to the public (2016)
- DEC and USCG permits obtained for UN & ODR Esplanades (2016)
 - Additional permits would be needed for final design



Asser Levy Park



Waterside Pier



Current Project and Next Steps

In April 2017, the City committed \$100M to close the gap between E 53rd and 61st Streets

- Next Steps
 - Summer 2017 release of RFP for design
 - Design team on board end of 2017
 - Ongoing community updates



53rd Street Node looking north



ODR and UN esplanades from Sutton Place looking south