

East Midtown Waterfront Esplanade

Community Working Group June 24, 2013










Agenda

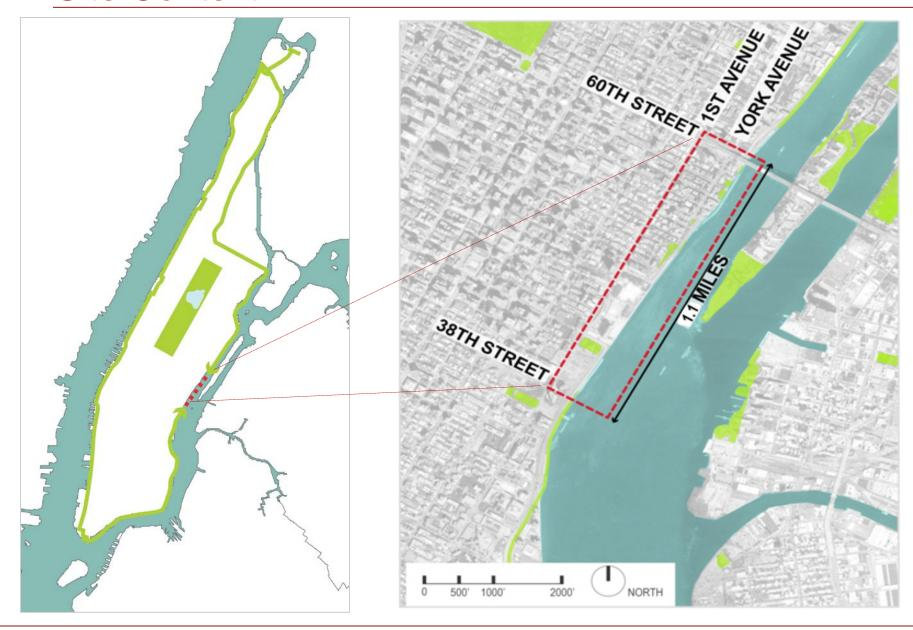
- I. Project Overview
 - a) Project Goals
 - b) Project Considerations
 - c) Progress Update
- **II. Pre-Concept Design**
 - a) Design Inspiration
 - b) Community Working Group 1 Meeting Summary
 - c) Responding to Community Aspirations
- III. Breakout Session
- IV. Reporting Back
- V. Project Timeline and Next Steps





Project Overview

Site Context



Project Overview

Contemplated by State legislation in July 2011:

 Sponsored by State Assemblymember Brian Kavanagh and State Senator Liz Krueger (locally by Councilmember Daniel Garodnick)

Project purpose:

 Construct a continuous greenway from East 38th – 60th Street along the East River to create a critical transportation connection and to provide new open space to alleviate chronic shortage in the immediate area




Project Goals

Provide Critical Transportation Route

Achieve major transportation need and policy goal by filling critical gap

- East Side of Manhattan lacks dedicated greenway for non-motorized transportation; creating one is a major public policy goal
- Improve transportation options for thousands of pedestrians, joggers, rollerbladers and cyclists
- Support alternative forms of transportation for New Yorkers and improve air quality





Bicyclist on 2nd Ave & 38th Street

NYC Bike Map in 2016

Protected Bicycle Path
Bicycle Lane
Shared Lane

Provide Waterfront Access & Open Space

Provide waterfront access and new open space for densely populated East Midtown communities

- Rare opportunity to create new open space
- CD 6 has least parkland of any community district
- Just over 1-mile stretch with virtually no public waterfront access, adjacent to Midtown and tourist destinations





View south from pedestrian bridge at 51st St

Create Safe Spaces for Wide Range of Users

Provide safe recreation areas for wide range of users, including children, the disabled and elderly

- Provide accessible areas for gathering, programming and play
- Recreation and rest areas for people of all ages and abilities
- New upland connections and esplanade will meet ADA requirements



Riverside Park South



Williamsburg Waterfront

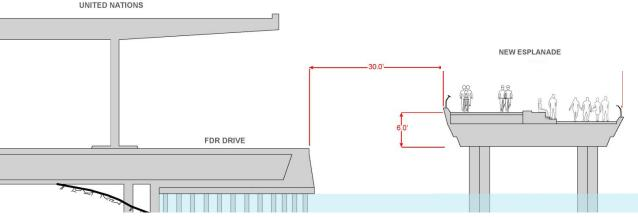


Hudson River Greenway

Re-Use Existing Waterfront Infrastructure


- Reuse western row of caissons remaining from the former temporary FDR Drive Outboard Detour Roadway
- Allows for 10 to 30-ft offset between esplanade and FDR Drive
 - Reduces traffic noise and air effects on esplanade users from the FDR Drive traffic
 - Provide access for maintenance and repair of the bulkhead
 - Minimize potential impacts on aquatic habitat






Improve Security & Emergency Access

- Increase ability to provide access for water-related emergencies
- Build ladders and swing hooks into esplanade structure for in-water rescues
- Facilitate water evacuation during major emergency







Project Considerations

Withstand East River Conditions

- Currents in this section of East River are strong and can be hazardous
 - Water level rises and falls considerably due to tides and boat wakes
 - Dangerous currents impose limits to potential water dependent uses
- Substantial existing infrastructure present (i.e. utility, subway, sewer)
- Narrow Federal Channel adjacent to Roosevelt Island



Endure Sea Level Rise & Major Storms

- Structure will be designed for 75 year minimum service life.
 - Base of esplanade will be two feet above projected MHW line, well above the current and projected 100-year flood elevation
 - 6 to 8-ft above the FDR drive elevation
- Structure will be designed to withstand storm condition loads (waves, wind, seismic)



Work Within Permitting Requirements

- Submitting permit applications to NYS
 Department of Environmental
 Conservation, US Army Corps, and US
 Coast Guard this year
- NYS Department of Environmental Conservation seeks to limit the coverage of new in-water structures



Construction of Outboard Detour Roadway (ODR)



Construction of Pier 15, East River Waterfront Esplanade Phase I

Project Progress Update

Waterside Pier (38th -41st Street)


- Connects to Glick Park to the south and the existing 37th Street upland connection
- 0.8 acres, extends approx. 50-ft into East River
- Formerly used by Con Ed for fuel deliveries and parking
- Environmental review completed and permit approvals obtained
- Construction anticipated to begin on sub-structure by end of 2013





UN Esplanade (41st -53th Street)

- Connection to Waterside Pier to the south and the proposed ODR Esplanade at 53rd Street
- Submission of permit applications to NYS Department of Environmental Conservation, US Army Corps, and US Coast Guard anticipated by end of 2013
- Expect to proceed with construction in 2020; contingent on refinancing/sale of UN Plaza Buildings 1 and 2









ODR Esplanade (53rd - 60th Street)

- Connection to Andrew Haswell Green and existing upland connection at 60th Street
- Connection to existing esplanade (51st 54th Street)
- Reuse caissons from former Outboard Detour Roadway
- Submission of permit applications to NYS Department of Environmental Conservation, US Army Corps, and US Coast Guard anticipated by end of 2013
- Anticipate commencing construction in 2016; contingent on advancement of UN Consolidation Building







Pre-Concept Design

Work Session Goals

✓ Present pre-concept design

✓ Collect your input on progress-to-date work

✓ Confirm next steps for your involvement and the project overall

Today's Presentation

Pre-Concept Design...

- Illustrates progress to date, including:
 - Agreed-upon and technically-tested access + connectivity proposals
 - Initial "test fit" for **configuration of program** and features
 - Preliminary suggestions for esplanade's potential "look and feel"

Your input today is critical to help us develop a final conceptual design

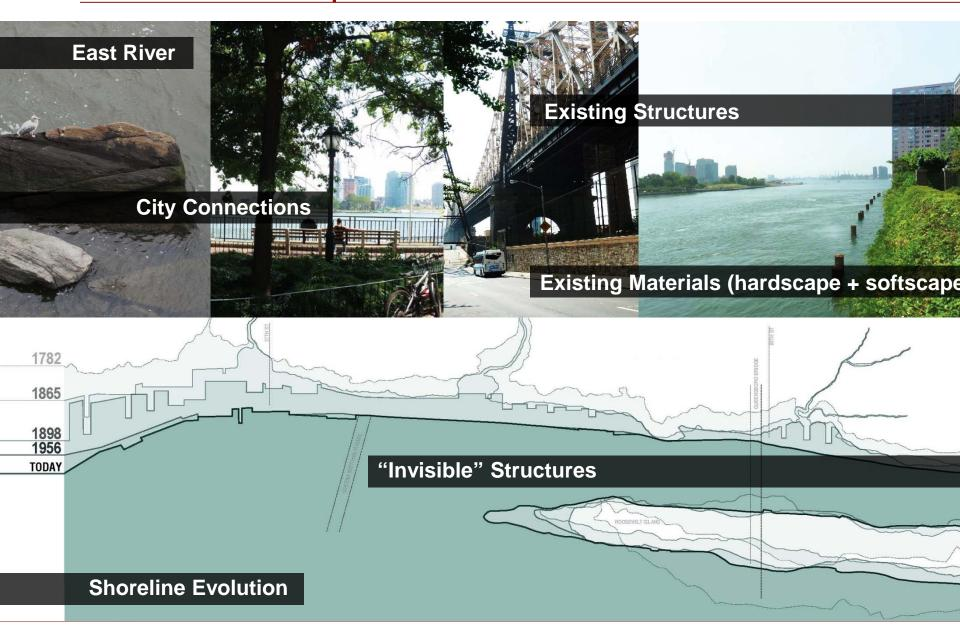
Design Inspiration

Completing the Missing Link





PHYSICAL Inspiration



EXPERIENTIAL Inspiration





PERFORMANCE Inspiration



Community Working Group Meeting 1

MAY 21, 2012

Community Working Group Meeting 1

Community Working Group:

- Community Boards 6 and 8
- 15 Neighborhood and tenant associations
- 7 Citywide organizations

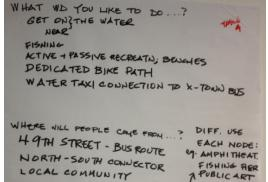
Questions Asked:

- What would you like to do on the East Midtown Waterfront Esplanade?
- Where will people be coming from? Where will they need to get on and off?
- What are the top 3 features you would like to see on the esplanade?

Themes:

Connections; Movement; Activities; Public Space







Aspirations DEFINITIONS

CONNECTIONS

- Access Points
- Circulation To/From The City

MOVEMENT

- Circulation Within Esplanade
- Physical Dimensions

ACTIVITIES

- Outdoor Program
- Activity Nodes/Synergies

PLACE-MAKING

- Character
- Signature Features









Responding to Community Aspirations


Sample Area 1

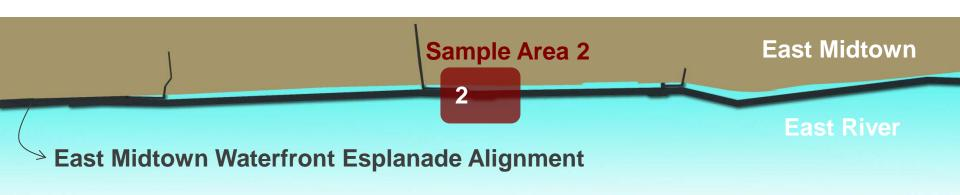
East Midtown

East River

East Midtown Waterfront Esplanade Alignment

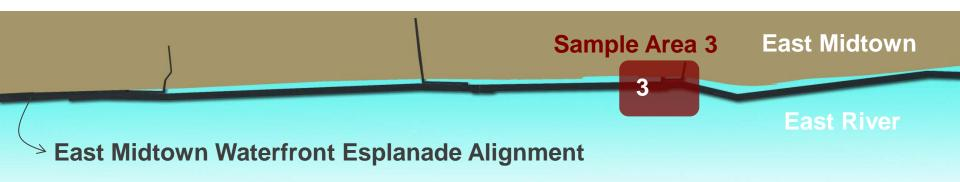
















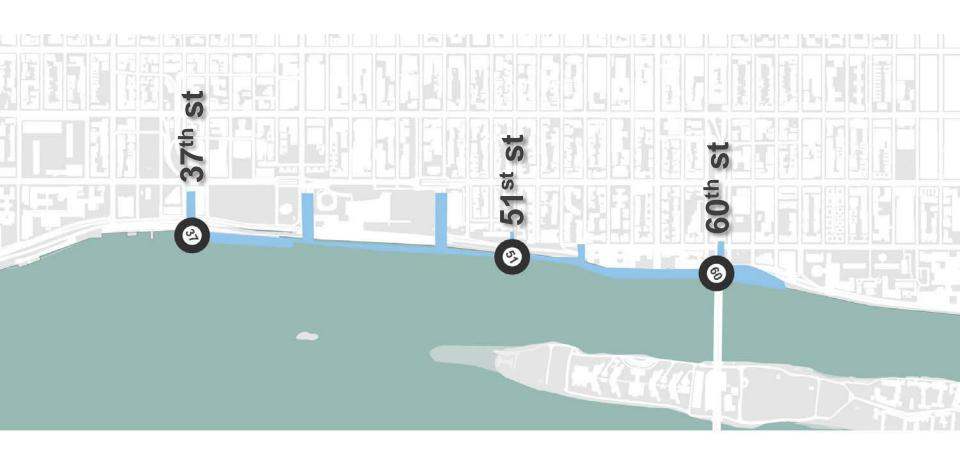
Aspirations SUMMARY

Connections

- Provide multiple points of access (about every 4 to 6 blocks)
- Maintain universal access

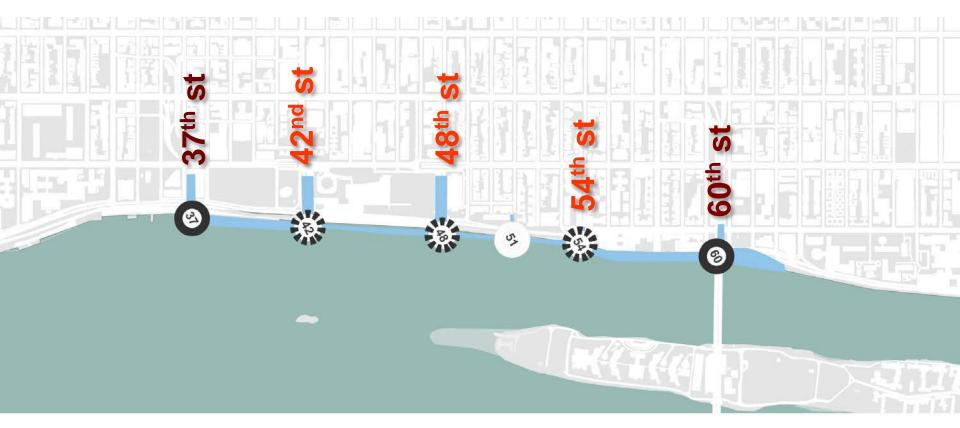


Connections



Existing Connections

Connections



Analyzed Existing and Potential Connections

(Visibility, Accessibility, Adjacencies, Connection To Existing Networks)

Determined Potential Connections

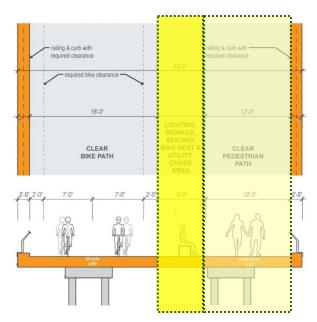
Aspirations SUMMARY

- Provide **separate bike and pedestrian** lanes/zones
- Organize spaces into distinct zones (moving vs. stopping)
- Concentrate active uses at "nodes" around access points
- Provide clear **wayfinding** system (signage, icons, open viewsheds)

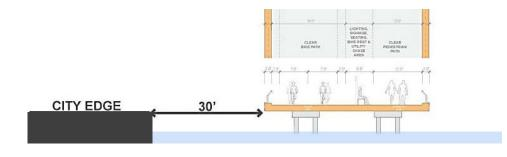


Movement

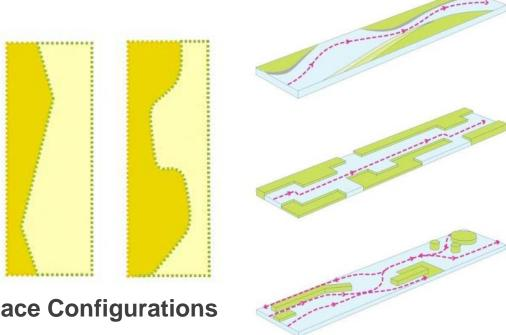
Design Process



1 Basic Dimensions

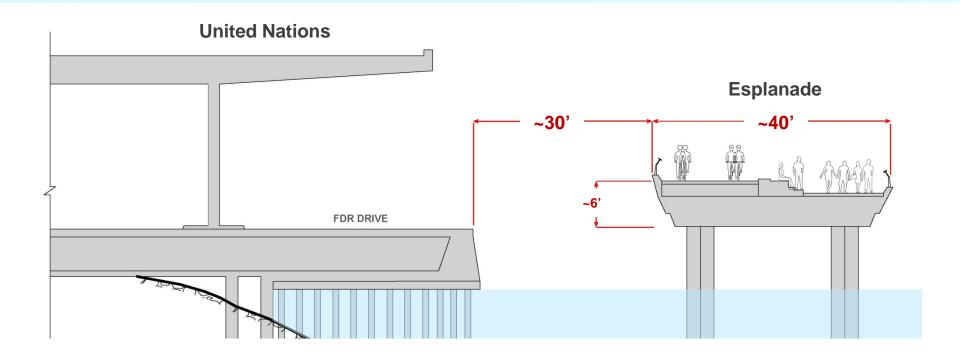


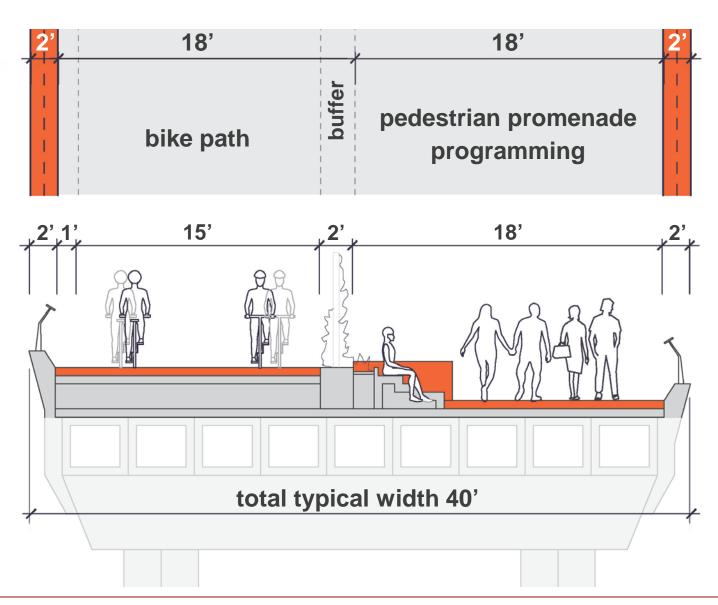
2 Location at Waterfront

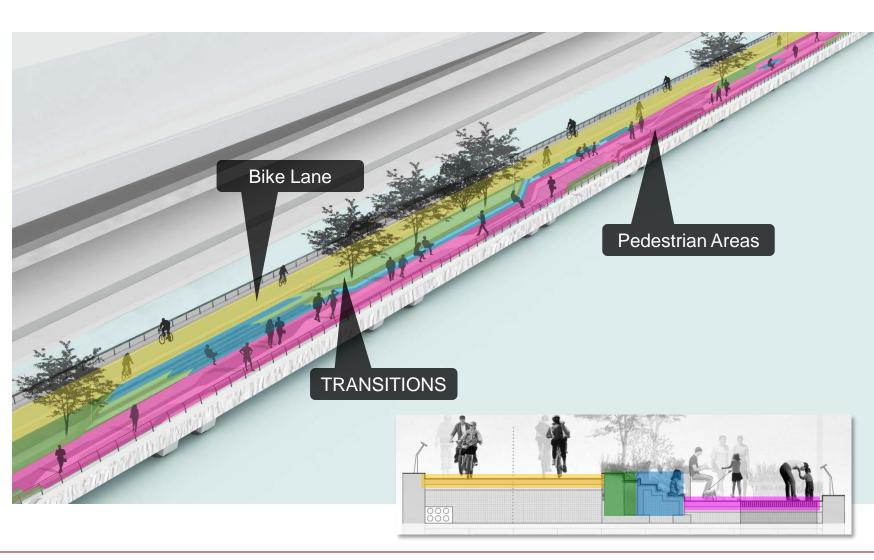


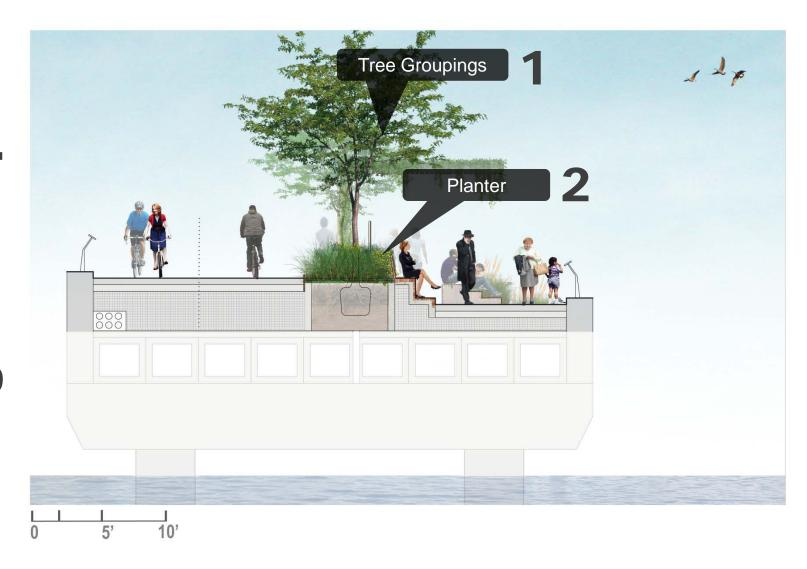
3 Studied Potential Open Space Configurations

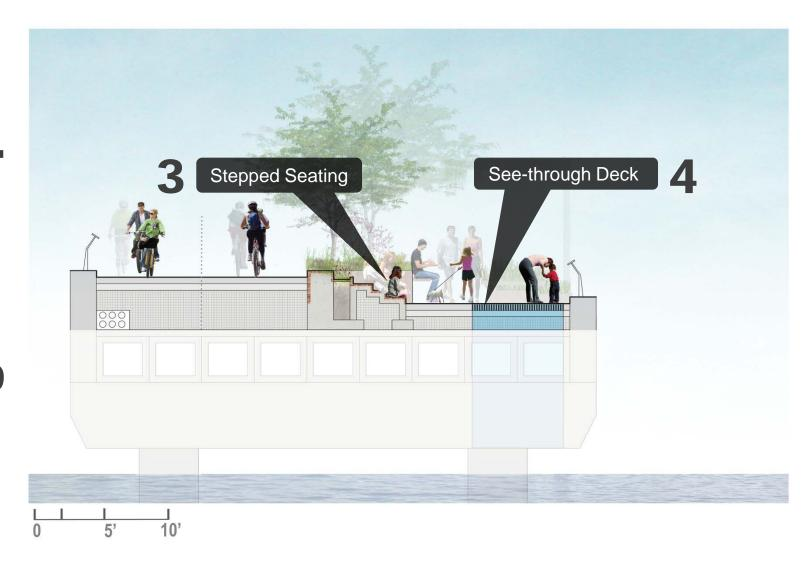


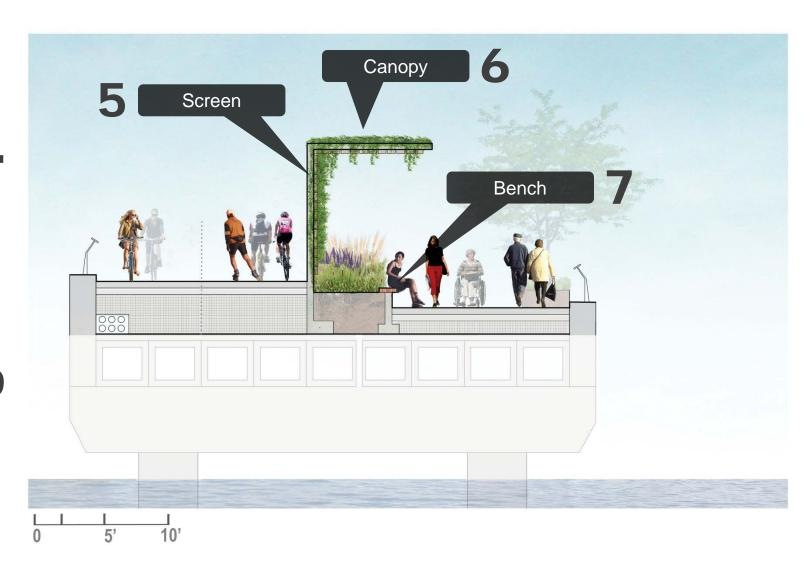


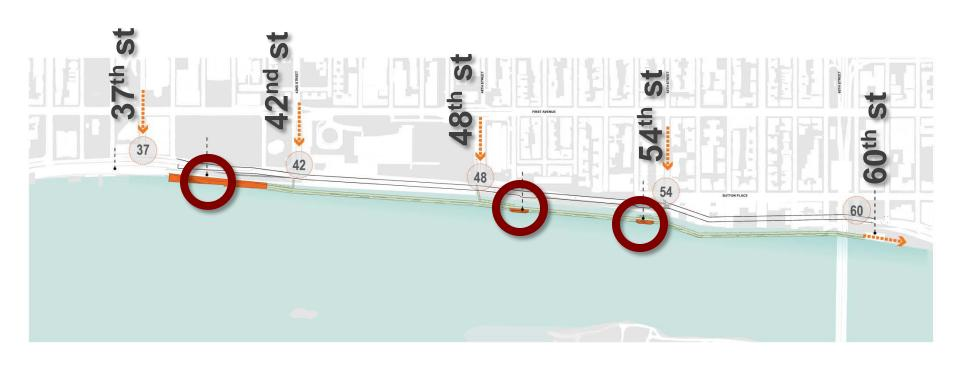








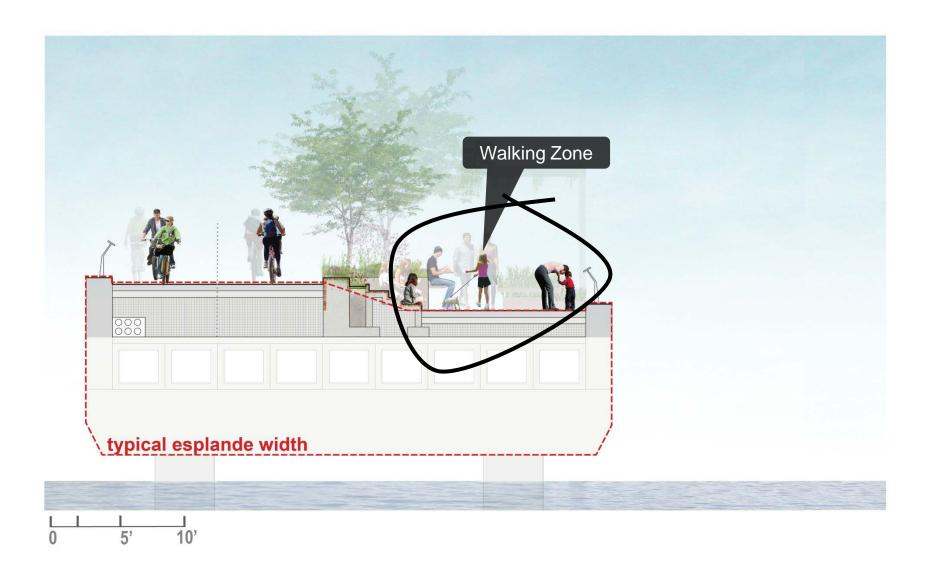


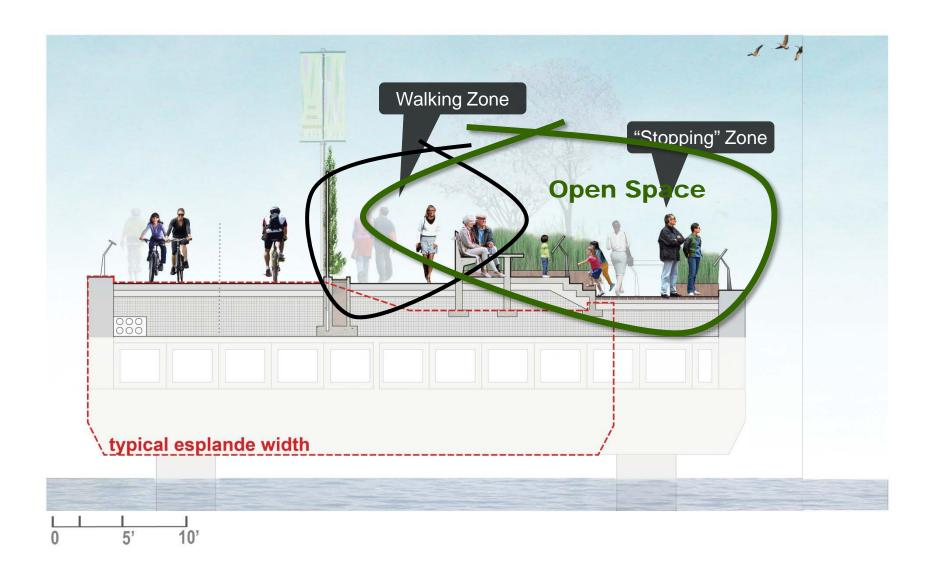


Node at 38th st

Node at 48th st

Node at 54th st





Aspirations SUMMARY

Activities

- Provide a diversity of uses and programs for all ages
- Organize programs to **maximize synergies** + land connections
- Facilitate all-weather use
- Include: Food and drink; Outdoor performance and gathering; Play; Fitness; Education + Interpretation; Restrooms



Activities













East Midtown Waterfront Esplanade Alignment

East River

East Midtown

Identifying Potential Synergies



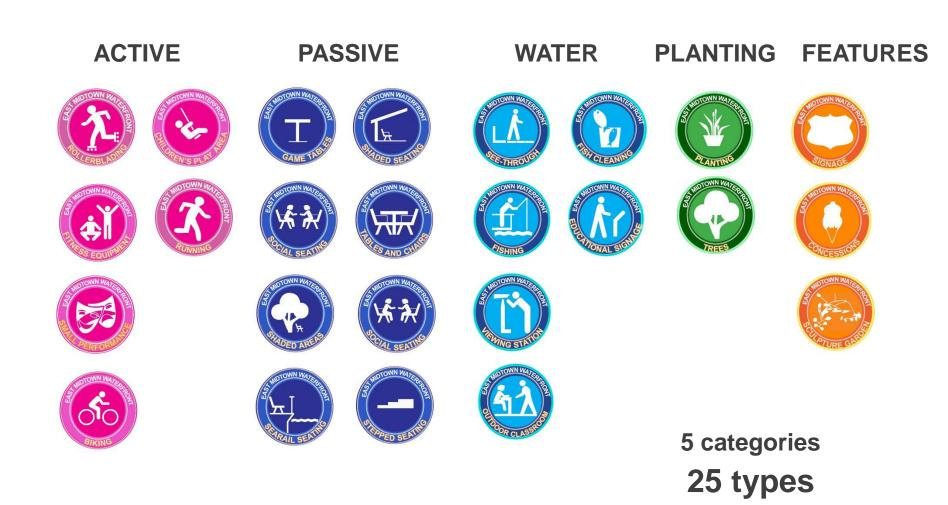




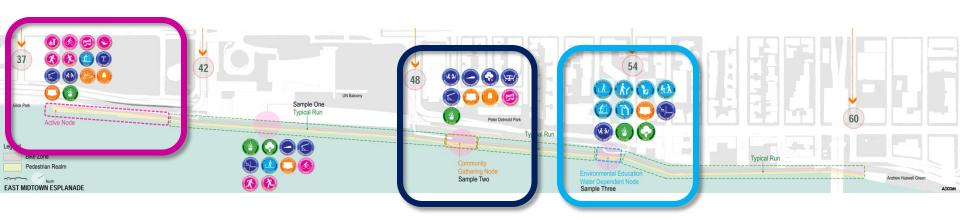




Activities



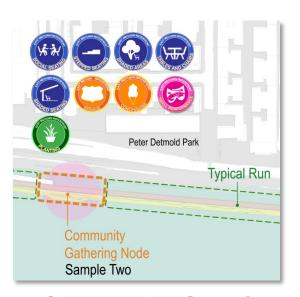
Activities




NODES



ACTIVE node

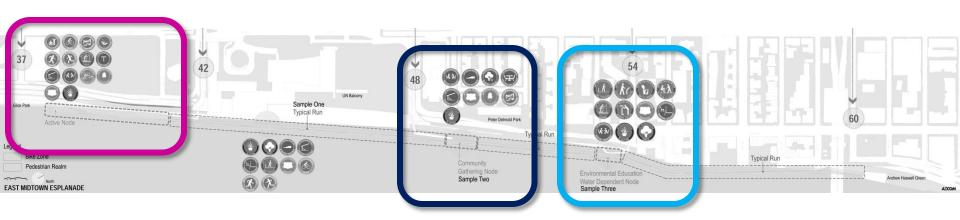


GATHERING node

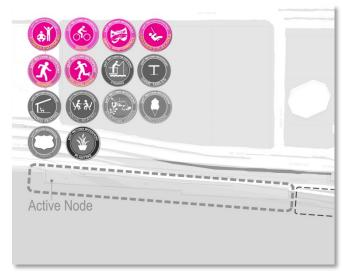


EDUCATION node

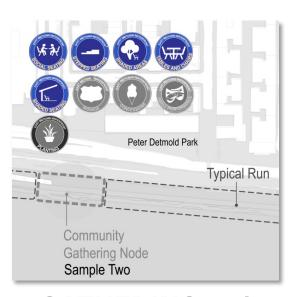
Activities



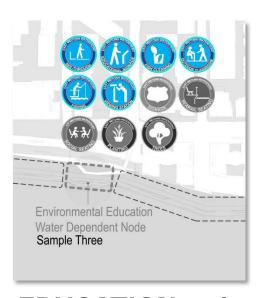
NODES



ACTIVE node



GATHERING node

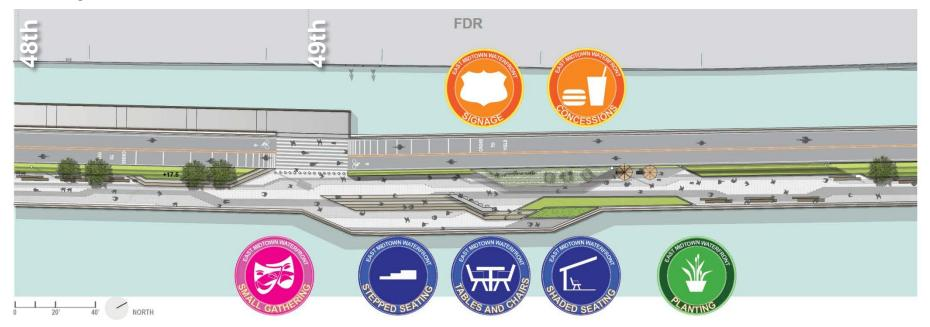


EDUCATION node

Activities



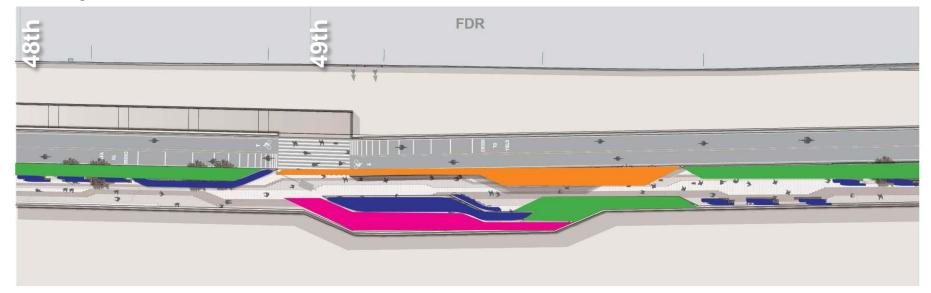
Sample Zone 2 : GATHERING Node at 48th ST



Activities



Sample Zone 2 : GATHERING Node at 48th ST



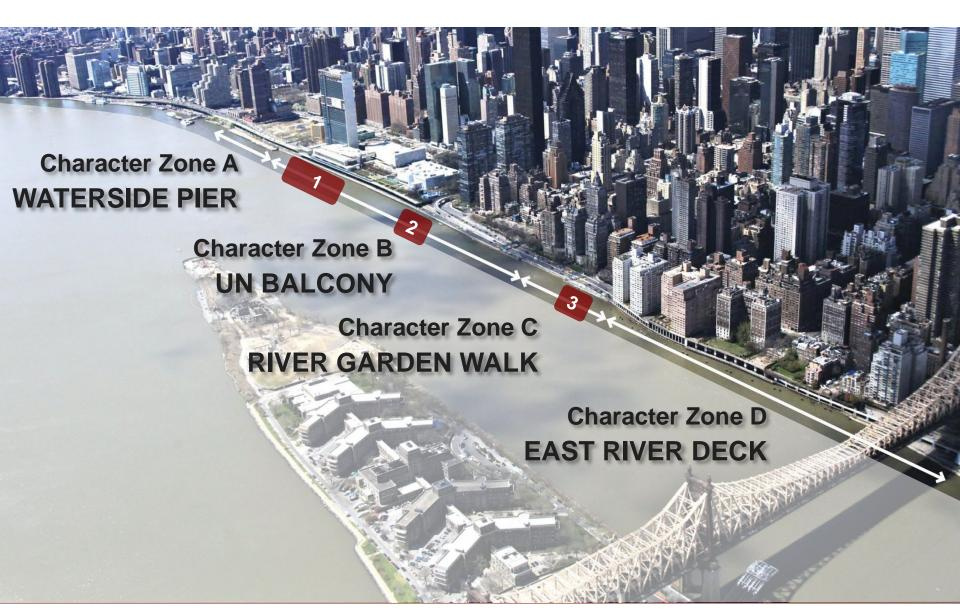
Aspirations SUMMARY

Place-Making

- Create a beautiful, authentic place (art, landscape, views) reflecting the character of this portion of the East River
- Balance quiet + active zones
- Integrate planting into the esplanade for shade, color, learning
- Facilitate habitat creation (land + aquatic)



Place-Making



Character Zone A WATERSIDE PIER



Character Zone B
UN BALCONY



Character Zone C RIVER GARDEN WALK



Character Zone D EAST RIVER DECK



Place-Making

Character Zone B
UN BALCONY (typical run)



Place-Making




Place-Making

Character Zone C RIVER GARDEN WALK





Break-Out Session



Reporting Back



Project Timeline + Next Steps

Anticipated Timeline

	Additional community outreach and meetings with agencies
	Submit environmental review for Waterside Pier, ODR & UN
2013	Esplanades
	File permit applications with Army Corps, Coast Guard, and DEC
	Commence Waterside Pier Sub-Structure construction
2015	Waterside Pier Sub-Structure construction complete, opens to public
2016	Commence construction of ODR Esplanade*
2018	Complete ODR Esplanade*
2020	Commence construction of UN Esplanade**
2024	Complete UN Esplanade**

^{*} Contingent on UNDC bond issuance

^{**} Contingent on sale/refinancing of UN Plaza 1 & 2

Next Steps

- Third working group meeting (targeting October) to present preferred conceptual designs
- Working group to be convened in the future when phases of esplanade receive funding and move forward
- Please send any additional ideas, comments, or questions to <u>EastMidtownWaterfront@nycedc.com</u>
- Visit the project web page: www.nycedc.com/project/east-midtown-waterfront



www.nycedc.com/project/east-midtown-waterfront
EastMidtownWaterfront@nycedc.com

Thank you!